

MarinTrust Standard V2

Whole fish Fishery Assessment Anchovy (Engraulis ringens) in FAO 87, northern border of Peruvian EEZ to 16° South

MarinTrust Programme Unit C, Printworks 22 Amelia Street London SE17 3BZ E: <u>standards@marin-trust.com</u> T: +44 2039 780 819



Table 1 Application details and summary of the assessment outcome

Application details and summary of the assessment outcome

Name(s): Pesquera Diamante SA, Tecnologica de Alimentos SA (TASA), Austral Group SAA, CFG Investments SAC, Pesquera Exalmar SA, Corporacion Pesquera Inca SAC (COPEINCA), Pesquera Hayduk SA, Pesquera Centinela SAC, Pesquera Caral SA,

Country: Peru							
Email address:		Applicant	Applicant Code				
Certification Body Details	S						
Name of Certification Bo	dy:	NSF					
Assessor Name	CB Peer Reviewer	Assessme	nt Days	Initial/Sur	veillance/ Re-approval		
Ana Elisa Almeida Ayres	Léa Lebechnech		2.5		Surveillance 1		
Assessment Period			Up to Augus	t 2023			
Scope Details							
Management Authority (Country/State)			Ministry of Production (PRODUCE)				
Main Species		Anchovy (Engraulis ringens) ["anchoveta", in Spanish] Carrot/red squat lobster (Pleuroncodes monodor ["munida", in Spanish] Longnose anchovy (Anchoa nasus) ["anchoveta blanca or "samasa", in Spanish]					
Fishery Location			FAO 87, northern border of Peruvian EEZ to 16° South				
Gear Type(s)			Purse seine (industrial fleet)				
Outcome of Assessment							
Overall Outcome			Pass				
Clauses Failed			None				
CB Peer Review Evaluation	on		Agree with th	he assessor'	s determination		
Fishery Assessment Peer	Review Group Evaluatio	on	Agree with the assessor's determination				
Recommendation			APPROVED				

Marine Ingredients Certifications Ltd (09357209) | Doc FISH2- Issued January 2022 – Version 2.2 | Approved by Libby Woodhatch Controlled Copy- No unauthorised copying or alteration permitted © Marine Ingredients Certifications Ltd., for authorised use only



Table 2. Assessment Determination

Assessment Determination

Anchovy (*Engraulis ringens*) ["anchoveta", in Spanish] is found throughout the south-eastern Pacific Ocean, ranging from Zorritos (4°30' S) in northern Peru to Chiloé (42°30' S) in southern Chile. Two stocks have been identified in Peruvian water:

- 1. The northern-central Peruvian stock, assessed and managed by Peru (this report);
- 2. The southern Peru/northern Chile stock, assessed and managed unilaterally by each country. In Chile, it corresponds to the regions of Arica and Parinacota, Tarapacá and Antofagasta (XV-II)

The anchovy fishery is the largest monospecific fishery of the world. This report assesses the purse seine fishery of the anchovy fishery from northern border of Peruvian EEZ to 16° south Peru (central-northern Peru). There are two Fishery Improvement Programs - FIPs in place for Peru anchovy covering the northern-central region since January 2017 with projected end date on December 2023: small scale purse-seine (direct human consumption) and industrial fishery (indirect human consumption). Only Industrial landings are used to produce fishmeal in Peru.

The species composition of the accompanying fauna is highly variable and influenced by environmental conditions, especially El Niño events. Upon examining previous reports, it becomes evident that typically, each species within the accompanying fauna makes up approximately 0.1% to 2.5% of the total landings. For deciding which species would be included in this assessment, it was calculated an average of the percentages of the species pointed in the latest 3 reports available for the region, which described results of 4 expeditions performed in 2023. It is important to notice that there was a Coastal Niño event in 2023, which influenced the pelagic subsystem of the Peruvian marine ecosystem, and consequently, catches composition of this year, resulting in some catches of accompanying fauna higher than the average. Besides anchovy, these species were included in this assessment: carrot/red squat lobster - *Pleuroncodes monodon* ("munida", in Spanish) and longnose anchovy - *Anchoa nasus* ("anchoveta blanca" or "samasa", in Spanish).

None of the species of this assessment is categorised as Endangered or Critically Endangered on International Union for Conservation of Nature's Red List of Threatened Species - IUCN's Red List neither appears in the Convention on International Trade in Endangered Species of Wild Fauna and Flora – CITES appendices; therefore, the all species were eligible for approval for use as MarinTrust Whole fish raw material.

The Peruvian fishing sector is governed by the General Fisheries Law (LGP Law N^o 25977) and the highest authority is the Ministry of Production – PRODUCE ("*Ministerio de la Producción*", in Spanish). Under PRODUCE, there is a Vice-ministerial Office of Fishery and Aquaculture. Marine Institute of Peru – IMARPE ("*Instituto del Mar del Perú*", in Spanish) is an entity attached to the PRODUCE, which conducts scientific research and provides advice and technical support to the government on fisheries issues. Each year, fishing is divided into two seasons. Hydroacoustic surveys are conducted and environmental and biological data are collected by IMARPE before each fishing season. The stock is assessed based on these data and a Maximum Limit of Total Allowable Catch - LMTCP ("*Límite Máximo de Captura Total Permisible*", in Spanish) is recommended for anchovy and longnose anchovy together.

The implementation and enforcement of fisheries laws and regulations is one of the stated functions of PRODUCE, through the General Directorate of Supervision, Inspection and Sanction – DGSFS ("Dirección General de Supervisión, Fiscalización y Sanción", in Spanish). Monitoring is conducted at sea by compliance observers and at port by PRODUCE. Third-party operators conduct landing operations verification at designated landing sites as well. The national observer program ("Programa Bitácoras de Pesca – PBP", in Spanish), fishing and Landings Surveillance Program (PVCPDAM), Vessel Departure Control checks and the Satellite Surveillance System of fishing vessels (SISESAT) are used to monitor industrial fishing operations. The surveillance system is so strong, that is difficult not to comply.

The first fishing season of anchovy in 2022 was from 19th May to 24th June, and landings composed 2,331,220 tons of anchovy, which represented 83,5% of the LMCTP. The second fishing season of 2022 lasted from 28th November 2022 to 05th February 2023 and 1,918,687 tons of anchovy were landed in central-northern Peru, reaching 84% of the LMTCP. In total, 4,249,907 tons of anchovy were landed during the two 2022 fishing seasons

Marine Ingredients Certifications Ltd (09357209) | Doc FISH2- Issued January 2022 – Version 2.2 | Approved by Libby Woodhatch Controlled Copy- No unauthorised copying or alteration permitted



of anchovy in central-northern Peru. The target reference point for the spawning biomass is 5,000,000 tons and the limit reference point for the spawning biomass is 4,000,000 tons. IMARPE recommends an exploitation rate below 0.35 (E<0.35) and the LMTCP established for the first 2023 fishing season of anchovy and longnose anchovy was 1,091,00 tons. The first 2023 fishing season has not started yet given the high amount of juveniles associated to the Coastal Niño event in 2023 that is happening this year.

Carrot/red squat lobster and longnose anchovy were assessed under category D, as they are not managed with a management plan and do not have reference point. Both passed the Productivity-Susceptibility Analysis (PSA).

In Peru, there are two onboard observer programs that report incidental catches in the pelagic fisheries (PBP and SALVAMARES). There are many interactions of anchovy fishery with Endangered, Threatened, Protected-ETP species, but the mortality rates are low and there are several measures in place to minimise the impacts on them.

The fishery does not have a significant negative impact on physical habitats as the gear used by the industry, purse seine, is pelagic, meaning that does not have a direct impact on the seabed.

Several management measures are in place to protect the species (temporally spawning and recruitment closures), Minimum Landing Size (MLS), catch's bycatch restrained to 5%, restricted areas and access to the fishery, updates on LMTCP according to fishing and environmental biological factors through the year, etc, which protect the environment and the species which rely on anchovy. Although anchovy is prey of several species, studies indicated that these species' dietary necessities have been adequately met in recent years and anchovy fishery is not exerting an adverse influence on species recovery.

The assessor recommends the approval of anchovy stock in FAO 87, northern border of Peruvian EEZ to 16° south of Peru for the production of fishmeal and/or fish oil under the current MarinTrust Whole fish Standard (v 2.0).

Fishery Assessment Peer Review Comments

The peer review comments are provided in full in Appendix B.

The assessment is comprehensive and very complete. Only minor comments. The peer-review (internal) comments have not been added. Not sure why is that.

Notes for On-site Auditor

None.



Table 3 General Results

General Clause	Outcome (Pass/Fail)
M1 - Management Framework	Pass
M2 - Surveillance, Control and Enforcement	Pass
F1 - Impacts on ETP Species	Pass
F2 - Impacts on Habitats	Pass
F3 - Ecosystem Impacts	Pass

Table 4 Species- Specific Results

List all Category A and B species. List approximate total percentage (%) of landings which are Category C and D species; these do not need to be individually named here

Category	Species	% landings	Outcome (Pass/Fail)		
			A1	Pass	
Catagory	Anchovy (Engraulis ringens) ["anchoveta", in	~ 72 65	A2	Pass	
Category A	Spanish]	~ 72,65	A3	Pass	
			A4	Pass	
Category D	Carrot/red squat lobster (<i>Pleuroncodes monodon</i>) [" <i>munida</i> ", in Spanish]	~ 21,92		Pass	
Category D	Longnose anchovy (Anchoa nasus) ["anchoveta blanca" or "samasa", in Spanish]	~1,15		Pass	



Table 5 Species Categorisation Table

Common name	Latin name	Stock	IUCN Redlist Category ¹	% of landings	Management	Category
Anchovy ("anchoveta", in Spanish)	Engraulis ringens	Anchovy in FAO 87, from 16° south to southern of Peru stock FAO 87	LC	~72,65	Ministry of Production – PRODUCE	A
Carrot/red squat lobster (" <i>munida</i> ", in Spanish)	Pleuroncodes monodon	Carrot/red squat lobster in FAO 87, from 16° south to southern of Peru stock FAO 87	LC	~21,92	Ministry of Production – PRODUCE	D
Longnose anchovy ("anchoveta blanca" or "samasa", in Spanish)	Anchoveta nasus	Longnose anchovy in FAO 87, from 16° south to southern of Peru stock FAO 87	LC	~1,15	Ministry of Production – PRODUCE	D

Species categorisation rationale

The Peruvian anchovy fishery is the largest monospecific fishery of the world. The species composition of the accompanying fauna is highly variable and influenced by environmental conditions, especially El Niño events. Upon examining previous reports from previous years, each species within the accompanying fauna usually makes up approximately 0.1% to 2.5% of the total landings. The anchovy fishery reports of Peru usually only cite the name of species found during the expeditions and do not provide their amount, neither their percentage on total landings. It is hard to compile landings data as Peru publishes daily reports of the landings and rarely publish a report with compiled quantitative data of the accompanying fauna. For deciding which species would be included in this assessment, it was calculated an average of the percentages of the species pointed in the latest 3 reports available for the region, which described results of 4 expeditions performed in 2023 (IMARPE^{1,2,3}, 2023). It is important to notice that there was a Coastal Niño event in 2023, which influenced the pelagic subsystem of the Peruvian marine ecosystem, and consequently, catches composition of this year.

In an 8-days-expedition performed by the cruise 2307-08 in north of Peru in July 2023 (IMARPE¹, 2023), 73,1% of the catches were composed by anchovy - *Engraulis ringens* ("*anchoveta*", in Spanish) in the region between Chimbote and Chicama, and 66,2%, in the region between Pisco and Supe, both in northern Peru (Figure 1). There was a 5-days-expedition in June 2023, in which anchovy composed 99,81% of the catches (IMARPE², 2023) [Figure 2]. In an "Hydroacoustic Evaluation Cruise of Anchoveta and other Pelagic Resources - Cr. 2302-04" performed from 22nd February to 24th March 2023, during a Coastal El Niño event, it was found 51,5% of anchovy on the total catch (IMARPE³, 2023) [Figure 3]. Thus, the average of anchovy in these four expeditions was 72,65%.

In July 2023 (IMARPE¹, 2023), 18,7% of the catches were composed by carrot/red squat lobster-*Pleuroncodes monodon* ["munida", in Spanish] during the expedition that covered the region between Chimbote and Chicama, and 26,5%, in the region between Pisco and Supe (Figure 1). This species was not reported in June 2023 expedition, however in February-March 2023 expedition, during the Coastal El Niño event, it was found 42,5% of carrot/red squat lobster in the catch [IMARPE³] [Figures 3]. In average, this species composed 21,92% of the catches of the 2023 expeditions.

In July 2023 expedition performed between Chimbote and Chicama, 4.6% of the catches were composed by longnose anchovy - *Anchoveta nasus ("anchoveta blanca"* or *"samasa"*, in Spanish) [IMARPE¹, 2023] [Figure 1]. Longnose anchovy and anchovy -

Marine Ingredients Certifications Ltd (09357209) | Doc FISH2- Issued January 2022 – Version 2.2 | Approved by Libby Woodhatch Controlled Copy- No unauthorised copying or alteration permitted

¹ <u>https://www.iucnredlist.org/</u>



Engraulis ringens ("anchoveta", in Spanish) are managed together under the same management regime and quota in Peruvian waters. Usually, the longnose anchovy constitutes a small fraction of the overall landings. However, during El Niño events, its catch noticeably rises (Bouhon Corrales, 2007 and Gutierrez, 2015, cited in MBA 2022). Hervas & Medley (2015, cited in MBA 2022) in a Marine Stewardship Council - MSC pre-assessment for the anchovy considered *Anchoveta nasus* and *Engraulis ringens* species as inseparable or practicably inseparable stocks, which means they are not separated in the catch. As longnose anchovy was not reported in the other expeditions, its catch was considered zero in those expeditions, an average of 1,15% was given for this species considering the results of the 4 expeditions as a whole and the species was included in this assessment.

Considering averages of 72,65% of anchovy; 21,92% of carrot/red squat lobster and 1,15% of longnose anchovy, these species composed about 95,72% of the catches. The remaining 4,28% was composed by diverse species, such as Eastern Pacific bonito - *Sarda chiliensis chiliensis* ("bonito", in Spanish), ctenophora, salpa, etc, and none of them presented an average higher than 0,1% considering the 4 expeditions. Thus, they were not included on this assessment.

In conclusion, besides anchovy, which was assessed under Category A, these species were included in this assessment:

- Category D: Carrot/red squat lobster Pleuroncodes monodon ("munida", in Spanish)
- Category D: Longnose anchovy ("anchoveta blanca" or "samasa", in Spanish)

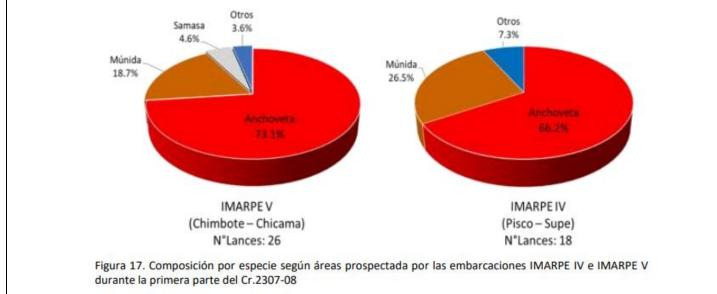
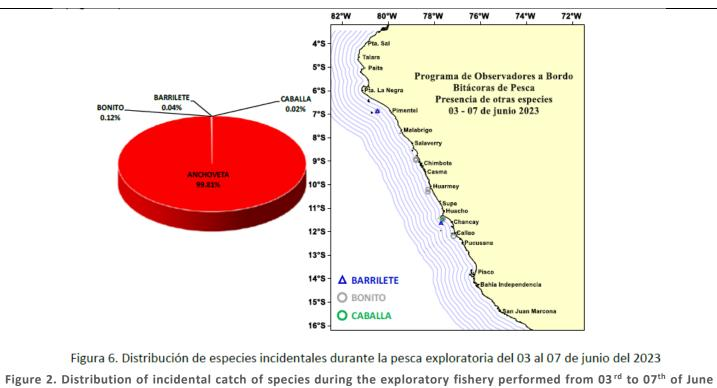


Figure 1. Distribution of incidental catch of species during the exploratory fishery performed from 14th to 21st of July 2023 in Northern Peru (IMARPE¹, 2023).





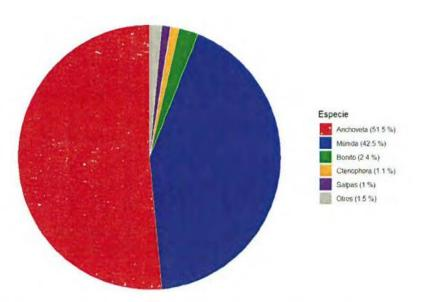


Figura 31 Composición por especies de las capturas obtenidas durante le Cr 2302-04.

Figure 3. Composition of catches during CR2302-04 from 22nd February to 24th March 2023, during a Coastal El Niño event (IMARPE³, 2023).

References

2023 (IMARPE², 2023).

Bouchon Corrales, M. 2007. Biología y pesquería de Samasa *Anchoveta nasus* (Kner y Steindachner, 1866) (pisces; Clupeiformes: Engraulidae) en el mar peruano. <u>https://repositorio.imarpe.gob.pe/handle/20.500.12958/2330</u>

IMARPE¹. 2023. Informe del monitoreo continuo de los aspectos biológico-pesqueros de la Anchoveta crucero 2307-08 primera parte (chimbote – morrope y callao – pisco) Del 14 al 21 de julio 2023. <u>https://www.gob.pe/institucion/imarpe/informes-publicaciones/4497547-informe-del-monitoreo-continuo-de-los-aspectos-biologico-pesqueros-de-la-anchoveta-crucero-2307-08-primera-parte-chimbote-morrope-y-callao-pisco</u>

Marine Ingredients Certifications Ltd (09357209) | Doc FISH2- Issued January 2022 – Version 2.2 | Approved by Libby Woodhatch Controlled Copy- No unauthorised copying or alteration permitted



IMARPE². 2023. Informe de la pesca exploratoria de la anchoveta en la región norte-centro (del 03 al 07 de junio del 2023). <u>https://www.gob.pe/institucion/imarpe/informes-publicaciones/4317845-informe-de-la-pesca-exploratoria-de-la-anchoveta-en-la-region-norte-centro</u>

IMARPE³. 2023. Informe sobre la situación del stock norte-centro de la anchoveta peruana (*Engraulis ringens*) al 25 de mayo v perspectivas de explotación para la primera temporada de pesca de 2023. https://cdn.www.gob.pe/uploads/document/file/4690761/Informe%20situacion%20stock%2003%20al%2005%20junio%202023-OF.%20667-2023-IMARPE-PCD.pdf?v=1686864801

MBA. 2022. Anchoveta, Peruvian (Chile, Peru) Engraulis ringens. Draft Assessment. <u>https://www.seafoodwatch.org/globalassets/sfw/pdf/expert-review/2022/100322/seafood-watch-peruvian-anchoveta-chile-peru-27723.pdf</u>



MANAGEMENT

The two clauses in this section (M1, M2) relate to the general management regime applied to the fishery under assessment. The clauses should be completed by providing sufficient evidence to justify awarding each of the requirements a pass or fail rating. A fishery must meet all the minimum requirements in every clause before it can be recommended for approval.

M1	Management Framework – Minimum Requirements							
IVIT	M1.1	There is an organisation responsible for managing the fishery.	Yes					
	M1.2	There is an organisation responsible for collecting data and assessing the fishery.	Yes					
	M1.3	Fishery management organisations are publicly committed to sustainability.	Yes					
	M1.4	Fishery management organisations are legally empowered to take management actions.	Yes					
	M1.5	There is a consultation process through which fishery stakeholders are engaged in decision- making.	Yes					
	M1.6	The decision-making process is transparent, with processes and results publicly available.	Yes					
		Clause outcome:	Pass					

M1.1 There is an organisation responsible for managing the fishery.

The Peruvian fishing sector is governed by the General Fisheries Law (LGP Law N^o 25977) promulgated on December 21, 1992, and the highest authority is the Ministry of Production – PRODUCE ("*Ministerio de la Producción*" in Spanish). Under PRODUCE, there is a Vice-ministerial Office of Fishery and Aquaculture.

PRODUCE formulate, design, execute and supervise the national and sectoral policy of fishing, aquaculture, micro and small business and industry. Regarding the fisheries sector, PRODUCE regulates the activity and promotes the harmonious development of the productive ecosystems of fisheries (Gob¹, 2023).

Vice-ministerial Office of Fishery and Aquaculture responsibilities include the creation and implementation of management plans, the conduct of fisheries research, the establishment of the regulatory framework for fisheries management, and the issuance and administration of regulations. Through Ministerial Resolutions and Supreme Decrees, annual catch limits and technical measures governing the fishery are published on the PRODUCE website.

There is an organisation responsible for managing the fishery. M.1.1 is met.

M1.2 There is an organisation responsible for collecting data and assessing the fishery.

Marine Institute of Peru – IMARPE ("Instituto del Mar del Perú" in Spanish) is an entity attached to PRODUCE, which conducts scientific research and provides advice and technical support to the government on fisheries issues. IMARPE is a specialized technical body, whose functions are oriented towards the generation of scientific knowledge that allows the Peruvian State to have scientific and timely advice for the sustainable use of the living resources of the sea and continental waters (Gob², 2023). IMARPE is responsible for conductions of stock assessments, recommendations of annual catches limits, establishment of temporary authorizations for the extraction of fishes, as well as maximum tolerance of juvenile specimens as bycatch.

Two to four scientific surveys encompassing the entire Peruvian coastline are conducted annually by IMARPE. Surveys collect oceanographic and environmental data, and are used to estimate total biomass, eggs and larvae production, anchovy population size structure, and reproductive status of the stocks. To address environmental variability, which is particularly influential in the Peruvian upwelling system, IMARPE employs remote sensing and in situ observations at sea and on land to conduct extensive and ongoing monitoring of the ecosystem. In addition, during atypical environmental conditions, a "Eureka" operation conducts hydroacoustic evaluation surveys with data acquired simultaneously by multiple industrial fishing vessels under the direction of IMARPE (Oliveros-Ramos et al., 2021).

Based on a predefined protocol, the IMARPE assess the stock and issues catch guidelines (IMARPE, 2015):

1. First, the stock size, structure, and biomass are estimated from the hydroacoustic surveys;

2. Size structure are projected under diverse circumstances (exploitation, growth, and mortality, which will vary according on anticipated environmental conditions during the projection period);

3. A decision table is built to recommend a Maximum Limit of Total Allowable Catch - LMTCP ("Límite Máximo de Captura Total Permisible", in Spanish), according to different scenarios

Marine Ingredients Certifications Ltd (09357209) | Doc FISH2- Issued January 2022 – Version 2.2 | Approved by Libby Woodhatch Controlled Copy- No unauthorised copying or alteration permitted



When population numbers are low, and the environment is unstable, further surveys are conducted. Although discards are not officially documented, they are indirectly factored into stock estimates via acoustic surveys and population length frequency statistics.

Oliveros-Ramos et al. (2021); Scott (2020) stated that fisheries management for the reduction fishery has significantly improved, and seasonal fishing closures are resulting in increased stock size and health of anchovy stocks.

Also, on September 9th, 2020, PRODUCE's General Directorate of Supervision, Inspection and Sanction – DGSFS ("*Dirección General de Supervisión, Fiscalización y Sanción*", in Spanish) issued Directive N° 061-2020-PRODUCE/DGSFS-PA, which set the rules for how PRODUCE will continue to share IMARPE information about illegal and unreported catches in the anchovy fishery. This information is used to come up with LMTCP recommendations for IMARPE.

There is an organisation responsible for collecting data and assessing the fishery. M.1.2 is met.

M1.3 Fishery management organisations are publicly committed to sustainability.

The LGP Law №. 25977, which is the most important law in the fishing sector, is based on sustainability as stated on its first article (Senace, 2023):

"Article 1. The purpose of this Law is to regulate the fishing activity in order to promote their <u>sustainable development</u> as a source of food, employment and income and of ensure a responsible use of hydrobiological resources, optimizing the economic benefits, in harmony with the preservation of the environment and conservation of biodiversity."

In the description of PRODUCE and IMARPE in government website, the commitment to sustainability is explicitly mentioned: <u>PRODUCE</u>

Gob¹(2023): "Our mission is to promote the development of agents in the productive sector, promoting innovation, quality and <u>environmental sustainability</u>, contributing to the competitiveness of the sector."

IMARPE

Gob² (2023): "We are a specialized technical body of the Ministry of Production, whose functions are oriented towards the generation of scientific knowledge that allows the Peruvian State to have scientific, truthful and timely advice for the <u>sustainable use of the living resources</u> of the sea and continental waters."

Fishery management organisations are publicly committed to sustainability. M1.3 is met.

M1.4 Fishery management organisations are legally empowered to take management actions.

PRODUCE was created by Law №. 27779 – 2002. The last regulation of the organization and roles of PRODUCE was approved by Supreme Decree 002-2017-PRODUCE (CDN¹, 2023).

The LGP Law N^o. 25977 is the most important law in the fishing sector and it was approved in 1992. The first major of this law was in 2008, through Legislative Decree 1027. This decree modified two articles related to PRODUCE to grant licenses for fishing activities, as following:

"Article 9. The Ministry of Production, based on scientific evidence available and socioeconomic factors, determines, depending on the type of fisheries, the fisheries management systems, allowable catch quotas, seasons and zones of fishing, regulation of fishing effort, fishing methods, minimum sizes of capture and other regulations that require the preservation and rational exploitation of resources hydrobiological.

The administrative rights granted are subject to the ordering measures that, by means of a legal provision of a general nature, dictates the Ministry.

(...)

Marine Ingredients Certifications Ltd (09357209) | Doc FISH2- Issued January 2022 – Version 2.2 | Approved by Libby Woodhatch Controlled Copy- No unauthorised copying or alteration permitted



Article 44. Concessions, authorizations and permits are specific rights that the Ministry of Production grants a specific term for the development of activities fishing activities, in accordance with the provisions of this Law and under the conditions determined by its Regulation.

It is the responsibility of PRODUCE to verify that the administrative rights granted are exercised in strict observance of the specifications set forth in the title itself granted as well as in accordance with the conditions and legal provisions issued, in order to ensure that these are used in accordance with the interest of the Nation, the common good and within the limits and principles established in this law, in the special laws and in the norms regulations on the matter.

In case of non-compliance, the Ministry of Production, through the technical bodies corresponding, issues the administrative resolution of expiration of the right granted that allow its reversion to the State, prior to the initiation of the respective administrative procedure, which ensure respect for the right of defence of the administered and with strict subjection to due procedure."

The second major modification of the LGP Law № 25977 was in 2018, through Legislative Decree 1393, which regulates the interdiction of illegal fishing. This decree incorporated an article related to the enforceability of sanction resolutions imposed by PRODUCE.

The third and most recent modification was in 2023, through Law Nº 31749. This law, among other things, establishes provisions aimed at the legal protection of the first nautical miles.

Regarding IMARPE, the Legislative Decree Nº 95, modified by the Urgency Decree Nº 015-2020 (FAO, 2023), establishes:

"Article. 1 Marine Institute of Peru - IMARPE

Marine Institute of Peru - IMARPE, is a Specialized Technical Public Organization attached to the Ministry of Production, which has legal status under Internal Public Law. It constitutes a budget statement.

(...)

Article 4. Roles of Marine Institute of Peru – IMARPE:

Marine Institute of Peru - IMARPE, in accordance with the provisions of the previous articles, has the following roles:

- a) Approve, execute and evaluate scientific and technological research plans, programs and projects, linked to its purpose:
- b) Develop scientific research on marine and continental resources, the ecological factors of interaction and those that promote the development of fishing and aquaculture;
- c) Develop oceanographic and limnological investigations of the Peruvian sea and continental waters respectively;
- d) Develop technological research on extraction, preservation on board and landing;
- e) Provide the Ministry of Production with the scientific bases for the rational administration of marine and continental resources:
- f) Promote the development of scientific and technological research, as well as the training, improvement and specialization of scientific and technical researchers;
- g) Assume, by delegation of the Government, its representation before international organizations regarding its purpose;
- h) Participate with other Public Organizations in the formulation of scientific and technological policies;
- Coordinate, with the academy, such as universities, institutes, among others, as well as with natural or legal persons, i) investigations of mutual interest;
- Disseminate the results of their studies and research to the scientific community and the general public; j)
- k) Sign agreements and/or contracts with individuals and/or legal entities, national and international, to promote national technical-scientific development in matters within its competence, subject to the pertinent legal provisions; and,
- Others that are established by legal device." I)

Fishery management organisations are legally empowered to take management actions. M.1.4 is met.

There is a consultation process through which fishery stakeholders are engaged in decision-making. M1.5

Marine Ingredients Certifications Ltd (09357209) | Doc FISH2- Issued January 2022 – Version 2.2 | Approved by Libby Woodhatch Controlled Copy- No unauthorised copying or alteration permitted



According to LGP Law Nº 25977: "Article. 3. The State encourages the widest participation of natural or legal Peruvian persons in the fishing activity and also promotes foreign investment subject to the relevant provisions of Peruvian legislation."

The Supreme Decree No. 012-2001-PE dictates a consultation process for modifying the regime of access to the extractive activity (CDN², 2023):

"11.2 To proceed with modifying the regime of access to the extractive activity, the Ministry of Fishing shall previously have the following information:

a) The will expressed in writing by the companies representing at least the 80% of the total volume of the capacity of the winery of the resources under the access regime if you intend to modify, together with 80% of the total installed capacity of them fishing industrial establishments that hold a license dedicated to processing them same resources; b) The corresponding information from IMARPE; y,

c) The recommendations of a panel of internationally recognized scientists in terms of research, specifically convened to assess the situation of the resource and its fishing.

11.2 The regime of access to the aquaculture activity is constituted by the authorizations and concessions granted in accordance with the regulations on the matter.

11.3 The regime of access to the fishing processing activity is constituted by the installation authorizations and operating licenses granted in accordance with the provisions of the Chapter IV of Title III of this Regulation."

National Fisheries Society – SNP (*"Sociedad Nacional de Pesquera"*, in Spanish) is a non-profit organization created by the fishing industry, which main aim is to lead the growth of fishing and aquaculture industries in Peru by combating illegal activities and supporting the protection of the environment through sustainable fishing, sound science, and creative techniques. SNP's goals include representing the industry in government forums and meetings and facilitating cooperation with government and regional departments that promote and grow Peru's fishing and aquaculture industries. Article 7º of the SNP's Ethical Code is devoted to complaints about the decision-making process. The government and SNP have made agreements to comply with transparent decision-making processes and deliver speedy resolutions to fisheries issues. Consequently, SNP will sponsor and ensure that the Peruvian State, in accordance with these commitments, will facilitate consultation and the effective participation of the industry, fishing workers, fishermen, and other institutions and organisations interested in the development of standards and policies pertaining to fisheries management.

According to the three-year audit conducted by MRAG for FisheryProgress of the Fishery Improvement Project Progress - FIP of Peru anchovy - industrial purse-seine fishery in northern region (FishChoice, 2019) the performance indicator "Decision making processes" of the component "Fishery specific management system" has been met and there were several advances on the participatory process in Peru fisheries last years:

"a) PRODUCE publish their proposed regulations and consult on them before they become official regulations. This was described by stakeholders at the FIP review meeting. Some evidence of this would be useful for full assessment. The Oannes network is a communication network for the fishing industry. There are 30,000 users in this network and email list. Oannes runs social networks for the fishing industry to generate dialogue. They also represent the fishing industry in meetings with government and in FIP meetings, they can use the information from their networks to express what the sector desires. The networks contain fishermen from all sectors as well as scientists.

Since September 2019, there has been a technical consultation meeting every two weeks, which involves SNP, relevant government departments and the national industry society. Anyone in the group can put something on the agenda for discussion. This is the main conflict resolution system, and examples were provided of the system solving disputes.

There is a "Forum for sustainable fisheries and aquaculture" (<u>http://www.fpas.pe/</u>), whose objective is to promote dialogue and research among the different actors in fisheries and aquaculture in Peru. Forum members include regulators, NGOs, companies and academics. The forum organizes multiple meetings per year both in Lima and regionally to discuss relevant topics such a management issues. There is also an electronic suggestions platform. This forum has increased the ability for all parties to be involved.

b) The management system includes consultation processes and there are many ways the government engages with forums and representative groups to gather opinions and solve issues. SG 80 is likely to be met.

c) The private industry network run by Oannes, and the and the public-private forum involves fishers from all sector and provide opportunity for all affected parties to be involved. The management system itself has informal and formal mechanisms

Marine Ingredients Certifications Ltd (09357209) | Doc FISH2- Issued January 2022 – Version 2.2 | Approved by Libby Woodhatch Controlled Copy- No unauthorised copying or alteration permitted



by which all interested parties can be involved. Government meet with stakeholders and receive their proposals as standard practice. SG80 is likely to be met."

Scot (2020) reinforces compliance with consultation process in the report of analyses of relevant information directed by the Marine Stewardship Council - MSC certification requirements:

"(SI-a | SG 80) The Forum for Sustainable Fishing and Aquaculture has been strengthened. Stakeholders participating from the forum include governmental entities, non-governmental entities, academia and fishing companies. (SI b | SG 80) There is now evidence that consultation procedures take place regularly and that feedback is accepted and considered by fishing managers, as shown by the adoption of regulations for the DHC fishery following consultations in 2016 and 2017. (SI c | SG 80) PRODUCE has implemented an online platform for any interested parties to provide suggestions for improvements, facilitating public participation and engagement".

There is a consultation process through which fishery stakeholders are engaged in decision-making. M.1.5 is met.

M1.6 The decision-making process is transparent, with processes and results publicly available.

In IMARPE website, it is possible to obtain several information of fishery, such as daily data of landings, biweekly reports with information of landings and sizes of the species caught, investigation reports that were used as support for the creation of Ministerial Resolutions, graphs of landings, fishing effort, sizes, distribution of catches, Catch Per Unit Effort (CPUE) per fishing season and others: https://www.imarpe.gob.pe/imarpe/index2.php?id seccion=reportes

In Peru government website, several communications and reports can be accessed, such as communications of temporal and special fisheries closures, reports of the situation of specific fish stocks and exploitation perspectives for fishing seasons, results of hydroacoustic evaluation cruises performed by IMARPE, updated of fishing LMTCPs through the year, etc: https://www.imarpe.gob.pe/imarpe/index2.php?id seccion=reportes. The reports provide the support data for the management decisions for the fisheries.

From stock assessment results, LMTCPs are set for the next fishing season based on formulas explicitly set out in decision tables by IMARPE. The protocol for establishing the LMTCP is transparent, as is a summary of the most recent season of fishery data, such as landings and CPUE.

Legislation has been enacted in a timely manner to respond to general decisions, such as when a facility must be closed due to the presence of juveniles. The temporal and special closure of fisheries is announced online and is based on information provided by captains of fishing vessels through electronic logbooks to DGSFS, which gives access of this data to IMARPE for given advice. For anchovy this process is regulated through Supreme Decree N° 024-2016-PRODUCE (El Peruviano, 2016) and it was applied recently considering the amount of juveniles caught this year (CDN³, 2023).

The decision-making process is transparent, with processes and results publicly available. M1.6 is met.

References

El Peruviano. 2016. Diario Oficial del Bicentenario. https://busquedas.elPeruviano.pe/dispositivo/NL/1453690-4

CDN1.2023.SupremeDecree002-https://cdn.www.gob.pe/uploads/document/file/360628/ROF.pdf?v=1568324665CDN1CDN2

002-2017-PRODUCE.

CDN². 2023. Supreme Decree 012-2001-PE.

https://cdn.www.gob.pe/uploads/document/file/418473/Decreto_Supremo_N%C2%BA_012-2001-PE.pdf?v=1573142303

CDN³. 2023. COMUNICADO N° 066-2023-PRODUCE/DGSFS-PA-SP. A-SP. Suspensión preventiva de actividad extractiva. https://cdn.www.gob.pe/uploads/document/file/4574309/comunicado-066-2023-produce-dgsfs-pa-sp.pdf?v=1684421953

FAO. 2023. Base de datos FAOLEX. Perú (Nivel nacional). Decreto Legislativo № 95 - Ley del Instituto del Mar del Perú (IMARPE). <u>https://www.fao.org/faolex/results/details/es/c/LEX-FAOC081735/</u>

Marine Ingredients Certifications Ltd (09357209) | Doc FISH2- Issued January 2022 – Version 2.2 | Approved by Libby Woodhatch Controlled Copy- No unauthorised copying or alteration permitted



FishChoice. 2019. Three-Year Audit Template. <u>https://fisheryprogress.org/sites/default/files/indicators-</u> <u>documents/Peruvian Anchovy IHC FIP Review 2019 GB2338 5.pdf#overlay-context=node/3546/actions-progress</u>

Gob¹. 2023. Información institucional. Ministerio de la Producción. <u>https://www.gob.pe/institucion/produce/institucional</u>

Gob². 2023. Información institucional. Instituto del Mar del Perú. <u>https://www.gob.pe/institucion/imarpe/institucional</u>

IMARPE. 2015. Protocolo "Estimación de la Captura Total Permisible del Stock Sur de la Anchovy Peruviana 3pp <u>http://www.imarpe.gob.pe/imarpe/archivos/informes/imarpe/protocolo_captu_stok_ancho_sur.pdf</u>

IMARPE. 2023. Reportes de la actividad pesquera. https://www.imarpe.gob.pe/imarpe/index2.php?id_seccion=reportes

Oliveros-Ramos, R., Ñiquen, M., Csirke, J., & Guevara-Carrasco, R., 2021. Management of the Peruvian Anchovy (*Engraulis ringens*) fishery in the context of climate change. Adaptive management of fisheries in response to climate change, 237. FAO Fisheries and Technical Paper No. 667., Pages 237-244. <u>https://www.fao.org/3/cb3095en/cb3095en.pdf</u>

Scott., Ian. 2020. Working Group Fishery Improvement Project Peru Anchovy Industrial Purse Seine (FIP- Anchovy) Component 1.2. Final. <u>https://cedepesca.net/wp-content/uploads/2021/01/200819-FINAL-PERU-C1.2.pdf</u>

Senace. 2023. Ley General de Pesca. DECRETO LEY № 25977. <u>https://www.senace.gob.pe/wp-content/uploads/filebase/senacenormativa/NAS-4-8-01-D-LEY-25977.pdf</u>

Links	
MarinTrust Standard clause	1.3.1.1, 1.3.1.2
FAO CCRF	7.2, 7.3.1, 7.4.4, 12.3
GSSI	D.1.01, D.4.01, D2.01, D1.07, D1.04,

M2	Surveil	lance, Control and Enforcement - Minimum Requirements	
IVIZ	M2.1	There is an organisation responsible for monitoring compliance with fishery laws and	Yes
		regulations.	
	M2.2	There is a framework of sanctions which are applied when laws and regulations are discovered to have been broken.	Yes
	M2.3	There is no substantial evidence of widespread non-compliance in the fishery, and no substantial evidence of IUU fishing.	Yes
	M2.4	Compliance with laws and regulations is actively monitored, through a regime which may include at-sea and portside inspections, observer programmes, and VMS.	Yes
		Clause outcome:	Pass

M2.1 There is an organisation responsible for monitoring compliance with fishery laws and regulations. The implementation and enforcement of fisheries laws and regulations is one of the stated functions of PRODUCE, through DGSFS. Fisheries' activities and landings are controlled under a specific program approved by Ministerial Resolution N° 027-2003-PRODUCE.

Monitoring is conducted at sea via compliance observers. There is also monitoring of landings at port from PRODUCE. Thirdparty operators conduct landing operations verification at designated landing sites.

The Fishing and Landings Surveillance Program (PVCPDAM), Vessel Departure Control checks and the Satellite Surveillance System of fishing vessels (SISESAT) are used to monitor industrial fishing operations (Arias Schreiber, 2012).

There is an organisation responsible for monitoring compliance with fishery laws and regulations. M.2.1 is met.

M2.2 There is a framework of sanctions which are applied when laws and regulations are discovered to have been broken. As mandated by the Regulations of the Organization and Functions of PRODUCE, a list of penalties and applicable legislation, fines, and fishing bans are published in PRODUCE website.

Marine Ingredients Certifications Ltd (09357209) | Doc FISH2- Issued January 2022 – Version 2.2 | Approved by Libby Woodhatch Controlled Copy- No unauthorised copying or alteration permitted



Other regulations pertinent to the application of sanctions in the fishing industry include:

- General Fisheries Law N° 25977 (Articles 76 to 83)
- Supreme Decree N° 012-2001-PE Regulation of the General Fisheries Law (Articles 126 to 150)
- Supreme Decree N° 016-2007-PRODUCE: Regulation of fishing and aquaculture inspections and sanctions: Inspectors' inspection powers, including the ability to issue fines for noncompliance
- Supreme Decree N° 024-2016-PRODUCE: Control and inspection measures (fines, licence revocations)

There is a framework of sanctions which are applied when laws and regulations are discovered to have been broken. M2.2 is met.

M2.3 There is no substantial evidence of widespread non-compliance in the fishery, and no substantial evidence of IUU fishing.

One of the objectives of the current management efforts is to organise data gathered by industrial fishing vessels and stimulate additional technology innovation and development to enable more effective ecosystem evaluation and monitoring.

The government made Vessel Monitoring System-VMS data from fleets available to the Global Fishing Watch (GFW) application beginning in October 2018. At the time, Peru was the first country in Latin America to give these data to the GFW platform, which aims to increase openness in fishing operations and eliminate Illegal, Unreported and Unregulated - IUU fishing globally, including vessels from industrial fleets.

The fishery is closed to new vessels, and all designated landing points are monitored around-the-clock to ensure that only vessels with permits are permitted to land catch. PRODUCE implemented a fishing closure to prevent unlawful activity and to limit the annual catch (Senate Bill N° 544-2019- PRODUCE).

The Protocol (N° 54-2019-MP-FN) published by PRODUCE intends to establish a mechanism that must be adopted to undertake surveillance operations against illegal fishing of marine fish species. Document N° 0005-2016-PCC / TC – Case of Judicial Resolutions in Fisheries was issued by the Constitutional Court (*"Tribunal Constitucional"*, in Spanish). With this judgement, the Constitutional Court concluded the request for conflict-of-jurisdiction fishery licences provided by judicial decisions.

PRODUCE has published Ministerial Resolution N° 306-2020, in which it specifies the criteria for determining the LMTCP for the Direct Human Consumption (DHC) sub-fishery. After a new Executive Table was convened in October 2021, the DS N° 024-2021-PRODUCE was authorised, implementing fisheries traceability system for the fishing industry, and with plans to gradually make it binding for the small-scale sector. Resolution stipulates that the combined LMTCP for the DHC and Indirect Human Consumption - IHC sub-fisheries should not exceed the IMARPE-recommended catch rate for the anchovy stock. The DGSFS of PRODUCE has issued Directive N°061-2020-PRODUCE/DGSFS-PA, which establishes the rules by which PRODUCE will continue to supply IMARPE with information regarding unlawful and undeclared fishing in the Peruvian anchovy fishery. This information is also used to determine IMARPE's LMTCP recommendations.

Since 2016, fishing vessels have been required to disclose their fishing locations and the percentage of juveniles in their catches. IMARPE evaluates such data to identify critical fishing zones with a high frequency of juvenile catches, in order to recommend temporary closures of these zones to PRODUCE. This form of protection for the juvenile population is especially critical during warming events, when the increasing overlap in the spatial distribution of adults and juveniles makes the latter more susceptible to capture. In addition, an electronic landing monitoring programme has been implemented, and a self-sampling procedure for fishing vessels has been promoted, both for fishing effort monitoring and biological, population, and ecological monitoring (e.g., size structure of anchovy, bycatch) – including the monitoring of anchovy size structure and bycatch (PRODUCE 2016; Oliveros-Ramos et al, 2021).

According to the three-year audit conducted by MRAG for FisheryProgress of FIP of Peru anchovy - industrial purse-seine fishery in Northern region (FishChoice, 2019):

"There is thought to be good compliance in the IHC fleet with the management system, because the surveillance system is so strong, it would be difficult not to comply".

Marine Ingredients Certifications Ltd (09357209) | Doc FISH2- Issued January 2022 – Version 2.2 | Approved by Libby Woodhatch Controlled Copy- No unauthorised copying or alteration permitted



There is no substantial evidence of widespread non-compliance in the fishery, and no substantial evidence of IUU fishing. M.2.3 is met.

M2.4 Compliance with laws and regulations is actively monitored, through a regime which may include at-sea and portside inspections, observer programmes, and VMS.

Current fisheries regulation mandates that industrial vessels operate a Satellite Tracking System (SISESAT) designed to keep them at least 5 nautical miles distance from the coast. In 2016, DGSFS built a mobile application and integrated it with the SISESAT system. According to PRODUCE, the software enables qualified inspectors to examine the location, speed, heading, and distance of fishing vessels to the coast with greater precision than traditional satellite systems. As per PRODUCE Supreme Decrees N° 10-2010, N° 5-2012, and N° 01-2013, mandatory Vessel Monitoring Systems (VMS) are in force. In addition, the electronic/radio log is necessary for the fisheries (PRODUCE, 2016). All designated landing spots are monitored around-theclock to ensure that only vessels with permits are permitted to land catch.

Landings and size composition of the industrial fleet are monitored continuously (24/7) at every landing site. Currently, IMARPE and PRODUCE onboard observers collect information from up to 80% of fishing trips, with VMS mandatory for the industrial fleet. Stock assessment is carried out by IMARPE, estimating the population structure from the results of the hydroacoustic surveys and projected under several harvest scenarios. Harvest scenarios are projected up to the next reproductive peak, and use different population parameters (e.g., growth, mortality) according to the environmental conditions (favourable or unfavourable) predicted during the period. The results are presented in the form of a decision table (IMARPE, 2015; IMARPE, 2023) used by PRODUCE to set the LMTCP for the current fishing season (Oliveros-Ramos et al., 2021).

The fishing season starts 15 days after authorization by PRODUCE. Between the authorization date and the beginning of the fishing season, an exploratory fishing trip is supervised by IMARPE. The objective is to update knowledge on the spatial distribution of the resource and particularly to identify areas with a high proportion of juveniles, in order to set temporal closures. The catch during the exploratory fishing is taken into account for the final setting of the LMTCP (Oliveros-Ramos et al., 2021).

During the anchovy assessment procedure, the estimated quantity and weight of juvenile animals landed during a fishing season (as a fraction of the LMTCP) are computed and reported to PRODUCE. This figure, referred to as the "juvenile LMTCP," provides an additional management criterion that strengthens the protection of juvenile individuals: it permits PRODUCE to close the fishery once landings reach the juvenile LMTCP, even if the full LMTCP has not been reached, thereby protecting the more diverse population during warming events (Oliveros-Ramos et al., 2021).

Compliance with laws and regulations is actively monitored, through a regime which may include at-sea and portside inspections, observer programmes, and VMS. M.2.4 is met. References

Arias Schreiber, M. 2012. The evolution of legal instruments and the sustainability of the Peruvian anchovy fishery. Marine Policy. https://www.sciencedirect.com/science/article/abs/pii/S0308597X11000698

FishChoice. 2019. Three-Year Audit Template. https://fisheryprogress.org/sites/default/files/indicatorsdocuments/Peruvian Anchovy IHC FIP Review 2019 GB2338 5.pdf#overlay-context=node/3546/actions-progress

IMARPE. 2015. Protocolo "Estimación de la Captura Total Permisible del Stock Sur de la Anchovy Peruviana 3pp http://www.imarpe.gob.pe/imarpe/archivos/informes/imarpe/protocolo captu stok ancho sur.pdf

IMARPE. 2023. Informe sobre la situación del stock norte-centro de la anchovy Peruviana (Engraulis ringens) al 25 de mayo y perspectivas de explotación para la primera temporada de pesca de 2023. https://www.gob.pe/institucion/imarpe/informespublicaciones/4283395-informe-sobre-la-situacion-del-stock-norte-centro-de-anchovy-Peruviana-engraulis-ringens

Oliveros-Ramos, R., Ñiquen, M., Csirke, J., & Guevara-Carrasco, R., 2021. Management of the Peruvian Anchovy (Engraulis ringens) fishery in the context of climate change. Adaptive management of fisheries in response to climate change, 237. FAO Fisheries and Technical Paper No. 667., Pages 237-244. https://www.fao.org/3/cb3095en/cb3095en.pdf



PRODUCE. 2	016. Decre	eto Suj	oremo N° 024-201	6. Est	ablece medidas para	fortalecer el co	ntrol y v	vigilancia de	la actividad
extractiva	para	la	conservación	у	aprovechamiento	sostenible	del	recurso	Anchovy.
https://busq	uedas.elPe	eruvian	o.pe/dispositivo/N	IL/145	<u> 3690-4</u>				
Links									
MarinTrust	Standard c	lause			1.3.1.3				
FAO CCRF					7.7.2				

D1.09

GSSI



CATEGORY A SPECIES

The four clauses in this section apply to Category A species. Clauses A1 - A4 should be completed for **each** Category A species. If there are no Category A species in the fishery under assessment, this section can be deleted. A Category A species must meet the minimum requirements of all four clauses before it can be recommended for approval. The clauses should be completed by providing sufficient evidence to justify awarding each of the requirements a pass or fail rating. The species must achieve a pass rating against all requirements to be awarded a pass overall. If the species fails any of these clauses it should be re-assessed as a Category B species.

Spe	cies	Name	Anchovy (Engraulis ringens) ["anchoveta", in Spanish]			
A1	Data Collection - Minimum Requirements					
A1.1 Landings da			ta are collected such that the fishery-wide removals of this species are known.	Yes		
A1.2 Sufficient ad		Sufficient ad	dditional information is collected to enable an indication of stock status to be	Yes		
		estimated.				
Clause outcome: P						

A1.1 Landings data are collected such that the fishery-wide removals of this species are known.

In Peru, landing data is monitored by independent third-party operators (SGS) in designated landing sites (Figure 5). IMARPE collects these data and use to assess the stock. It is possible to follow daily data of landings in IMARPE website. The first fishing season of anchovy in 2022 was from 19th May to 24th June, and landings composed 2,331,220 tons of anchovy, which represented 83,5% of the LMCTP (IMARPE¹, 2022). The second fishing season of 2022 lasted from 28th November 2022 to 05th February 2023) and 1,918,687 tons of anchovy were landed in central-northern Peru (IMARPE², 2023), reaching 84% of the LMTCP. In total, 4,249,907 tons of anchovy were landed during the two 2022 fishing seasons of anchovy in central-northern Peru.

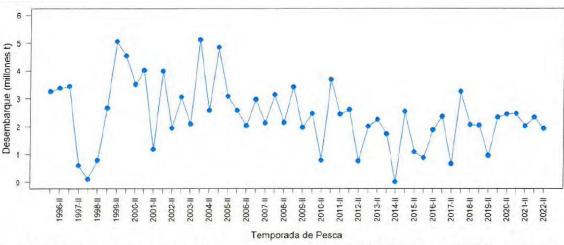


Figura 2. Desembarques de anchoveta por temporada de pesca, desde 1996-II hasta 2022-II, en región nortecentro del litoral peruano. Fuente: IMARPE.

Figure 4. Annual landings of anchovy (millions t) per fishing season registered in the central-northern region of the Peruvian coast, from 1996 to 2022 (IMARPE¹, 2023).

Landings data are collected such that the fishery-wide removals of this species are known. A.1.1 is met.

A1.2 Sufficient additional information is collected to enable an indication of stock status to be estimated.

IMARPE is the scientific institute in charge in carrying out most of the research that PRODUCE uses to develop fishery management policies in Peru. Since 1982, the IMARPE has monitored anchovy populations using acoustic techniques through twice-yearly hydroacoustic cruises along the geographical range of the anchovy population. In these surveys, performed before each fishing season, IMARPE monitors oceanographic conditions and carries out direct biomass estimates and onboard sampling to estimate size structure and reproductive parameters (IMARPE, 2020). The IMARPE's PBP deploys observers aboard fishing vessels in order to collect biological samples, while a private company collects them at ports. All data are analysed and used to

Marine Ingredients Certifications Ltd (09357209) | Doc FISH2- Issued January 2022 – Version 2.2 | Approved by Libby Woodhatch Controlled Copy- No unauthorised copying or alteration permitted

 $\ensuremath{\mathbb{C}}$ Marine Ingredients Certifications Ltd., for authorised use only



calculate the catch quotas for the two anchovy fishing seasons per year for both the northern-central and southern stock (Arias Scheiber & Halliday 2013; Arias Schreiber 2013). When conditions are anomalous, real-time monitoring is intensified.

This year, in response to the coastal 2023 El Niño event, IMARPE has intensified its observations with six operations in the sea. These operations have provided information on the abundance, distribution, and maturity of anchovy stock. The operations revealed that anchovy stocks were mainly coastal and juveniles were abundant, but the analysis of reproductive indicators suggested that maturation was increasing. Based on this information, IMARPE closed some areas and the catch of juveniles was limited to 145,000 tons to ensure the sustainability of the stock. (IMARPE², 2023).

Sufficient additional information is collected to enable an indication of stock status to be estimated. A.1.2 is met. References

Arias Schreiber, M. & Halliday, A. 2013. Uncommon among the commons? Disentangling the sustainability of the Peruvian anchovy fishery. Ecology and Society 18(2): 12. <u>http://dx.doi.org/10.5751/ES-05319-180212</u>

Arias Schreiber, M. 2013. Institutions for sustainable fisheries governance – the case of the commercial Peruvian anchovy fishery. Phd Dissertation, Bremen University. <u>http://elib.suub.uni-bremen.de/edocs/00103233-1.pdf</u>

IMARPE 2020. Informe sobre "Situación del stock sur de Anchovy Peruviana (Engraulis ringens) y perspectivas de explotación para la temporada de pesca 2020". OFICIO N° 523-2020-IMARPE/PE. 13 pp. https://cdn.www.gob.pe/uploads/document/file/1310481/Informe-correspondiente-Oficio-523-2020-IMARPE-PE.pdf IMARPE. 2022. Situación del stock norte - centro de la anchoveta peruana (Engraulis ringens) al 01 de noviembre y perspectivas de explotación segunda temporada de 2022. para la de pesca https://cdn.www.gob.pe/uploads/document/file/3869208/Situaci%C3%B3n%20del%20stock%20norte%20%E2%80%93%20ce ntro%20de%20la%20anchoveta%20peruana%20%28Engraulis%20ringens%29.pdf?v=1669234821

IMARPE¹. 2023. Informe sobre la situación del stock norte-centro de anchoveta peruana (*Engraulis ringens*) al 25 de mayo y perspectivas de explotación para la primera temporada de pesca de 2023. https://cdn.www.gob.pe/uploads/document/file/4641482/ANEXO-OF.%20614-2023-IMARPE-PCD-Informe%20Situacion%20Stock%20Anchoveta.pdf?v=1685720365

IMARPE². 2023. Informe final de la pesca exploratoria de la anchoveta en la región norte-centro (del 03 al 12 de agosto del 2023).

https://cdn.www.gob.pe/uploads/document/file/5056743/INFORME%20FINAL%20PESCA%20EXP.%20ANCHOVETA%20NC.pdf ?v=1693255539

Links	
MarinTrust Standard clause	1.3.2.1.1, 1.3.2.1.2, 1.3.2.1.4, 1.3.1.2
FAO CCRF	7.3.1, 12.3
GSSI	D.4.01, D.5.01, D.6.02, D.3.14

A2	Stock A	Stock Assessment - Minimum Requirements							
AZ	A2.1	A stock assessment is conducted at least once every 3 years (or every 5 years if there is substantial supporting information that this is sufficient for the long-term sustainable management of the stock), and considers all fishery removals and the biological characteristics of the species.	Yes						
	A2.2	The assessment provides an estimate of the status of the biological stock relative to a reference point or proxy.	Yes						
	A2.3	The assessment provides an indication of the volume of fishery removals which is appropriate for the current stock status.	Yes						
	A2.4	The assessment is subject to internal or external peer review.	Yes						
	A2.5	The assessment is made publicly available.	Yes						
		Clause outcome:	Pass						

Marine Ingredients Certifications Ltd (09357209) | Doc FISH2- Issued January 2022 – Version 2.2 | Approved by Libby Woodhatch Controlled Copy- No unauthorised copying or alteration permitted



A2.1 A stock assessment is conducted at least once every 3 years (or every 5 years if there is substantial supporting information that this is sufficient for the long-term sustainable management of the stock), and considers all fishery removals and the biological characteristics of the species.

The stock assessment is conducted annually by IMARPE and a mid-year evaluation is performed to evaluate the status of the stock before the second fishing season. The stock assessment report summarises the full "situation of the stock", including extensive discussion of the outcomes of the hydroacoustic cruises, the oceanographic conditions, stock data originating from the fishery, the fishing perspective for the next fishing period, and many other variables. The assessment also incorporates the catch data collected from the fishery via logbooks and landing inspections, the characteristics of the species, the Catch per Unit Effort, size distribution, spawning biomass and all biological, fishing and ecosystem information available (IMARPE¹, 2023)

A stock assessment is conducted annually and it considers all fishery removals and the biological characteristics of the species. A.2.1 is met.

A2.2 The assessment provides an estimate of the status of the biological stock relative to a reference point or proxy.

The IMARPE stock assessment provides an indication of the estimated biomass at the start of the fishing season, based primarily on the results of the hydroacoustic cruises, and this number is updated during the fishing season. On 01st November 2022, before starting the second 2022 fishing season, the estimated biomass was 6,800,000 tons (IMARPE¹, 2023). In July 2023, the estimated biomass was 6,167,775 tons (IMARPE², 2023).

Two main reference points are established for the stock:

- The target reference point for the spawning biomass is 5,000,000 tons;
- The limit reference point for the spawning biomass is 4,000,000 tons.

The assessment provides an estimate of the status of the biological stock relative to a reference point or proxy. A.2.2 is met.

A2.3 The assessment provides an indication of the volume of fishery removals which is appropriate for the current stock status.

Anchovy stock is strongly dependent on environmental variables, resulting in rapid fluctuations in biomass. Considering the costal El Niño happening this year, the latest stock assessment has considered several exploitation rates (E) for different



scenarios: unfavourable (Strong El Niño) and neutral-unfavourable (Weak El Niño) [Figure 6] for establishing the LMTCP using the decision tables set in IMARPE (2020).

IMARPE recommends an exploitation rate below 0.35 (E<0.35) and the LMTCP established for the first 2023 fishing season of anchovy and longnose anchovy was 1,091,00 tons (PRODUCE, 2023).

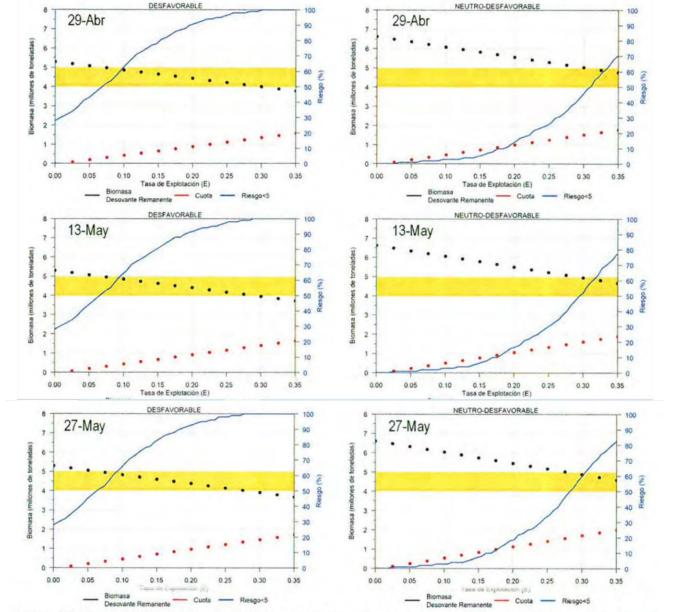


Figura 40. Figuras de las Tablas de Decisión, asociadas a los escenarios ambientales desfavorables (panel izquierdo) y neutro-desfavorables (panel derecho) con probable inicio de temporada el 29 de abril, 13 de mayo y 27 de mayo de 2023.

Figure 5. Figures of decision tables associated to the different unfavourable environmental scenarios (on the left) and neutral-unfavourable (on the right) for the possibles dates (29th April, 12rd May and 27th May of 2023) of the beginning of the first 2023 fishing season for anchovy stock in northern Peru. (IMARPE¹, 2023). The x-axis contains the different exploitation rates (E) and for each value of E, it is marked the corresponding catch quota (red dots, whose values are reading in the left side of y-axis). The black dots corresponding to the spawning biomass that, according to projections, would be available for the following reproductive process by applying each exploitation rate. The yellow bar marks the target reference point for the spawning biomass and the limit reference point for the spawning biomass. The blue line corresponds to the risk or probability of having a spawning biomass lower than 5,000,000 tons (whose scale is reading on the left y-axis) after applying each exploitation rate (IMARPE¹, 2023).

Marine Ingredients Certifications Ltd (09357209) | Doc FISH2- Issued January 2022 – Version 2.2 | Approved by Libby Woodhatch Controlled Copy- No unauthorised copying or alteration permitted



The assessment provides an indication of the volume of fishery removals which is appropriate for the current stock status. A.2.3 is met.

A2.4 The assessment is subject to internal or external peer review.

The FIP in force has achieved formal collaboration with IMARPE and a signed memorandum of understanding in 2018 with PRODUCE which established terms for technical collaboration towards fisheries' sustainability. A consultant's report was presented (Dec 2019) to IMARPE and SNP on the role of the Management Strategy Evaluation (MSE) approach to, among other issues, improve the determination of stock status in the fishery. Different combinations of target harvest rate and different stock size thresholds were tested. Following presentation of results of the MSE, IMARPE have been requested to add more harvest strategies and operating models and to generate more discussion with stakeholders on improving the quality of stock assessments.

According to MBA (2023): "IMARPE methods to assess the anchovy stock were peer reviewed by an international panel of experts in 2009 and again by FAO experts in 2014 (FAO 2014). FAO experts provided a series of recommendations to IMARPE such as using integrative, indirect methods for stock assessment, long-term projections, harvest control rules for different environmental conditions, and including catches and biomass of all fleets, etc. However, it was concluded that there is a high standard scientific support towards the management of fisheries in Peru (FAO 2014)."

The assessment is subject to internal or external peer review. A2.4 is met.

A2.5 The assessment is made publicly available.

Reports of stock assessments and advice on LMTCP for the anchovy stocks can be found on Peru government website under the PRODUCE-IMARPE option: <u>https://www.gob.pe/institucion/imarpe/informes-publicaciones?sheet=40</u>

In IMARPE website, it is possible to obtain several information of fishery, which are used as support for the management decisions, such as daily data of landings, biweekly reports with information of landings and sizes of the species caught, investigation reports that were used as support for the creation of Ministerial Resolutions, graphs of landings, fishing effort, sizes, distribution of catches, CPUE per fishing season and others: https://www.imarpe.gob.pe/imarpe/index2.php?id_seccion=reportes

The assessment is made publicly available. A2.5 is met.

References

MBA. 2023. Draft Assessment for Review Anchovy, Peruvian (Chile, Peru) *Engraulis ringens*. Monterrey Bay Aquarium. Seafood Watch. <u>https://www.seafoodwatch.org/globalassets/sfw/pdf/expert-review/2022/100322/seafood-watch-peruvian-anchovy-chile-peru-27723.pdf</u>

IMARPE. 2020. Protocolo Elaboración de la Tabla de Decisión para la determinación del Límite Máximo de Captura Total Permisible por temporada de pesca en la pesquería del Stock Norte-Centro de la anchoveta peruana. https://www.gob.pe/institucion/imarpe/informes-publicaciones/1202194-elaboracion-de-la-tabla-de-decision-para-ladeterminacion-del-limite-maximo-de-captura-total-permisible-por-temporada-de-pesca-en-la-pesqueria-del-stock-nortecentro-de-la-anchoveta-peruana

IMARPE¹. 2023. Informe sobre la situación del stock norte-centro de anchoveta peruana (*Engraulis ringens*) al 25 de mayo y perspectivas de explotación para la primera temporada de pesca de 2023. https://cdn.www.gob.pe/uploads/document/file/4641482/ANEXO-OF.%20614-2023-IMARPE-PCD-Informe%20Situacion%20Stock%20Anchoveta.pdf?v=1685720365

IMARPE². 2023. Informe sobre la situación del stock norte-centro de la anchoveta peruana (*Engraulis ringens*) actualizada al 05 de junio de 2023 e informe de avance de la pesca exploratoria (03 al 05 de junio del 2023) - of. 667-2023-imarpe/pcd. https://cdn.www.gob.pe/uploads/document/file/4690761/Informe%20situacion%20stock%2003%20al%2005%20junio%2020 23-OF.%20667-2023-IMARPE-PCD.pdf?v=1686864801

Marine Ingredients Certifications Ltd (09357209) | Doc FISH2- Issued January 2022 – Version 2.2 | Approved by Libby Woodhatch Controlled Copy- No unauthorised copying or alteration permitted



 PRODUCE. 2023. Resolución Ministerial N.º 191-2023-PRODUCE.

 https://cdn.www.gob.pe/uploads/document/file/4640233/RM%20N%C2%BA%20191-2023-PRODUCE.pdf?v=1685673735

 Links

 MarinTrust Standard clause
 1.3.2.1.2, 1.3.2.1.4, 1.3.1.2

 FAO CCRF
 12.3

 GSSI
 D.5.01, D.6.02, D.3.14

A3	Harvest Strategy - Minimum Requirements							
AJ	A3.1	There is a mechanism in place by which total fishing mortality of this species is restricted.	Yes					
	A3.2	Total fishery removals of this species do not regularly exceed the level indicated or stated in the stock assessment. Where a specific quantity of removals is recommended, the actual removals	Yes					
		may exceed this by up to 10% ONLY if the stock status is above the limit reference point or proxy.						
	A3.3	Commercial fishery removals are prohibited when the stock has been estimated to be below the limit reference point or proxy (small quotas for research or non-target catch of the species in other fisheries are permissible).	Yes					
		Clause outcome:	Pass					

A3.1 There is a mechanism in place by which total fishing mortality of this species is restricted.

In order to monitor the resources and compliance of fishing fleets, four programs are in place: the logbooks program (PBP) with onboard observers since 1996, to cover the fleet behaviour, species and size composition of catches, discards, and interactions with other species and the habitat; gathering information at the landing ports; the satellite vessel tracking system (SISESAT); and scientific surveys.

As indicated previously, the catch of anchovy in the area is regulated through an annual LMTCP set by PRODUCE based on the recommendations given by IMARPE. Catches are monitored on a daily basis during the fishing season and it is closed when the LMTCP is reached (if it is not, a date limit is previously set). Temporal bans are also set to protect the stock when the number of juveniles in the catch surpasses a 10% limit.

There is a mechanism in place by which total fishing mortality of this species is restricted. A.3.1 is met.

A3.2 Total fishery removals of this species do not regularly exceed the level indicated or stated in the stock assessment. Where a specific quantity of removals is recommended, the actual removals may exceed this by up to 10% ONLY if the stock status is above the limit reference point or proxy.

Anchovy catches are closely monitored by the authorities. The LMTCP has never been exceeded (Scot, 2020). During the first 2022 fishing season 83,5% of LMTCP (IMARPE¹, 2023), was taken and in the second season, 84% (IMARPE², 2023) [Figure 6].

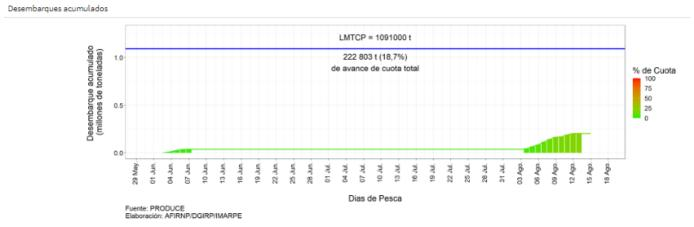


Figure 6. Accumulated landings of anchovy and percentage of quota progress in the northern region of the Peruvian coast from 29th May to 18th August 2023 (IMARPE³, 2023).

Marine Ingredients Certifications Ltd (09357209) | Doc FISH2- Issued January 2022 – Version 2.2 | Approved by Libby Woodhatch Controlled Copy- No unauthorised copying or alteration permitted



In July 2023, the estimated biomass was 6,167,775 tons (IMARPE², 2023), being well above the target reference point for the spawning biomass of 5,000,000 tons and the limit reference point for the spawning biomass of 4,000,000 tons, as well in previous years in history (Figure 7).

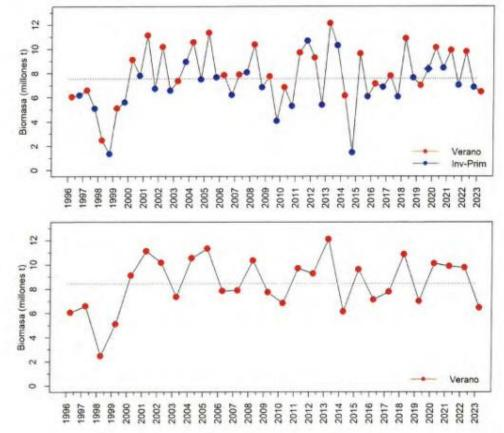


Figura 22. Biomasa acústica de la anchoveta observada por Crucero de Evaluación desde 1996 a 2023 (a excepción del invierno-primavera de 2019): serie de todos los cruceros (panel superior) y sólo cruceros de verano (panel inferior).

Figure 7. Acoustic biomass of anchovy observed in the evaluation cruise from 1996 to 2023 (with the exception of the winter-spring of 2019: series of all cruises in the upper part and only summer cruises in the bottom part. The red dots refers to value sin summer and the blue ones, in winter (IMARPE¹, 2023).

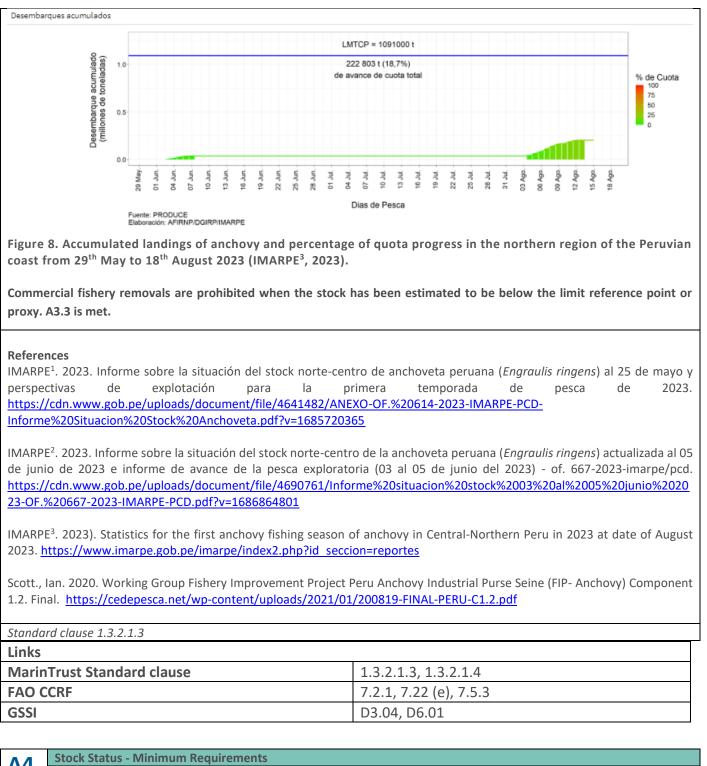
Total fishery removals of this species do not regularly exceed the level indicated or stated in the stock assessment. A.3.2 is met.

A3.3 Commercial fishery removals are prohibited when the stock has been estimated to be below the limit reference point or proxy (small quotas for research or non-target catch of the species in other fisheries are permissible).

There has been no biomass estimate which was lower than the 4,000,000 tons limit reference point since 1998, and so it is not clear whether the fishery would be closed in the event that the estimate fell below the limit reference point. However, the Rate of Exploitation is set to ensure a low risk of the stock biomass falling below the target reference point, and fishing activity is suspended or cease totally in certain areas when some tolerable limits (juveniles catches, for example) are exceeded.

Considering the biological conditions of the stock (high amounts of juveniles), the probability that coastal 2023 El Niño event continue until the 2024 summer, IMARPE has not recommend yet the opening of the first 2023 fishing season for anchovy in northern region and it is conducting additional exploratory fishing cruises to monitor the biomass of the stock (IMARPE², 2023). The accumulated landings and the associated LMTCP during each fishing season, are also constantly available online, almost in "real-time" (Figure below).





A4	Stock	Status - Minimum Requirements	
A 4	A4.1	The stock is at or above the target reference point, OR IF NOT:	Yes
		The stock is above the limit reference point or proxy and there is evidence that a fall below the limit reference point would result in fishery closure OR IF NOT: The stock is estimated to be below the limit reference point or proxy, but fishery removals are prohibited.	
		Clause outcome:	Pass

Marine Ingredients Certifications Ltd (09357209) | Doc FISH2- Issued January 2022 – Version 2.2 | Approved by Libby Woodhatch Controlled Copy- No unauthorised copying or alteration permitted



A4.1 The stock is at or above the target reference point, OR IF NOT:

The stock is above the limit reference point or proxy and there is evidence that a fall below the limit reference point would result in fishery closure OR IF NOT:

In July 2023, the estimated biomass was 6,167,775 tons (IMARPE¹, 2023), being well above the target reference point for the spawning biomass of 5,000,000 tons and the limit reference point for the spawning biomass of 4,000,000 tons (Figure below).

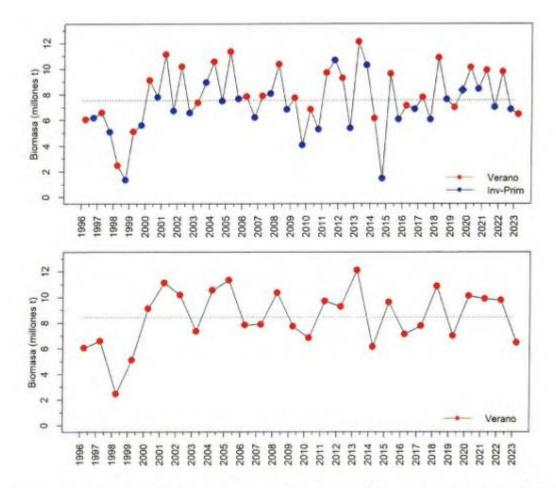
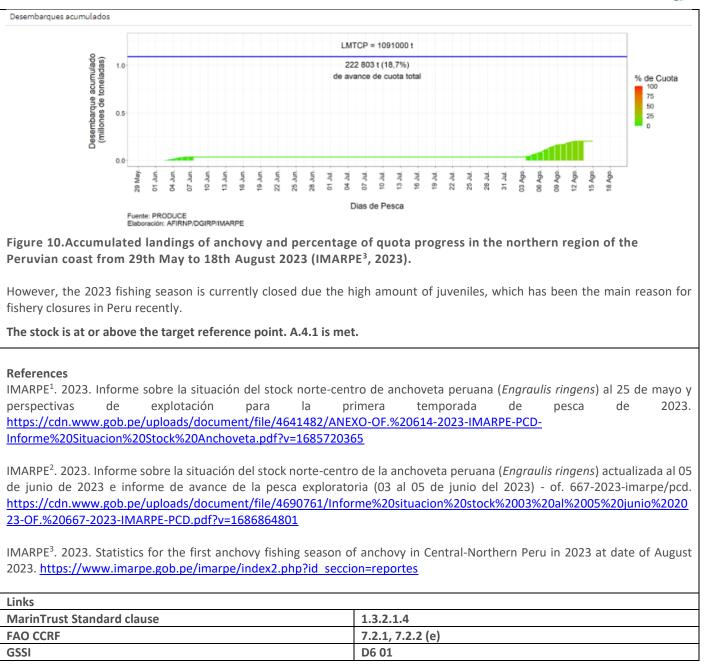


Figura 22. Biomasa acústica de la anchoveta observada por Crucero de Evaluación desde 1996 a 2023 (a excepción del invierno-primavera de 2019): serie de todos los cruceros (panel superior) y sólo cruceros de verano (panel inferior).

Figure 9. Acoustic biomass of anchovy observed in the evaluation cruise from 1996 to 2023 (with the exception of the winter-spring of 2019: series of all cruises in the upper part and only summer cruises in the bottom part. The red dots refers to value sin summer and the blue ones, in winter (IMARPE¹, 2023).

During the first 2022 fishing season 83,5% of LMTCP (IMARPE², 2023), was taken and in the second season, 84% (IMARPE³, 2023) [Figure 10].







CATEGORY D SPECIES

Category D species are those which are not subject to a species-specific management regime. In the case of mixed trawl fisheries, Category D species may make up the majority of landings. The comparative lack of scientific information on the status of the population of the species means that a risk-assessment style approach must be taken.

Productivity Attribute	Value	Score				
Average age at maturity (years)	5-6 ¹	2				
Average maximum age (years)	5 ²	1				
Fecundity (eggs/spawning)	1,000-50,000 ¹	2				
Average maximum size (cm)	8 ¹	1				
Average size at maturity (cm)	2.7 ²	1				
Reproductive strategy	Demersal spawner ¹	2				
Mean trophic level	3.20 ²	2				
Average Productivity Score						
Susceptibility Attribute	Value	Score				
Availability (area overlap)	<10% of the stock	1				
Encounterability (the position of the stock/specie within the water column relative to the fishing ge		1				
Selectivity of gear type	Retained	3				
Post-capture mortality	Retained	3				
	Average Susceptibility Score	2				
	PSA Risk Rating (From Table D3)	Pass				
	ic: from Easter Island to Gulf of Tehuantepec, epth range of 50 - 900 m ² (Figure 11) ² . istribution Map for <i>Pleuroncodes monodon</i> (carrot squat lobster),					
Carrot/red squat lobster is found in Eastern Pacific Chiloe Island, Chile. It is a benthic species, with de Computer Generated Native D with modelled year 2050 native Currently known distribution: Eastern P	here relevant) ic: from Easter Island to Gulf of Tehuantepec, epth range of 50 - 900 m ² (Figure 11) ² . istribution Map for <i>Pleuroncodes monodon</i> (carrot squat lobster), e range map based on IPCC RCP8.5 emissions scenario acific: from Easter Island to Gulf of Tehuantepec, Mexico, south to Childe Island,	Pass				
Carrot/red squat lobster is found in Eastern Pacific Chiloe Island, Chile. It is a benthic species, with do Computer Generated Native D With modelled year 2050 nativ Currently known distribution: Eastern P Chile.	here relevant) ic: from Easter Island to Gulf of Tehuantepec, epth range of 50 - 900 m ² (Figure 11) ² . istribution Map for <i>Pleuroncodes monodon</i> (carrot squat lobster), e range map based on IPCC RCP8.5 emissions scenario					

Marine Ingredients Certifications Ltd (09357209) | Doc FISH2- Issued January 2022 – Version 2.2 | Approved by Libby Woodhatch Controlled Copy- No unauthorised copying or alteration permitted



¹MSC. 2022. Chile Squat Lobsters Camanchaca Demersal Trawl Fishery. Public certification report. March 2022. First Reassesment. <u>https://fisheries.msc.org/en/fisheries/chile-squat-lobsters-and-nylon-shrimp-camanchaca-demersal-trawl-fishery/@@assessments</u>

²Palomares, M.L.D. and D. Pauly. Editors. 2023. SeaLifeBase. World Wide Web electronic publication. <u>https://www.sealifebase.ca/summary/Pleuroncodes-monodon.html</u>

³AquaMaps. 2019. Computer generated distribution maps for *Pleuroncodes monodon* (carrot squat lobster), with modelled year 2050 native range map based on IPCC RCP8.5 emissions scenario. <u>https://www.aquamaps.org/receive.php?type of map=regular&map=cached</u> *Standard clauses 1.3.2.2*



Species Name	Longnose anchovy ("anchoveta blanca" or "samasa", in Spanish) - Anchoveta nasus					
Productivity Attribute	e Value	Score				
Average age at maturity (years)	1.1 ¹	1				
Average maximum age (years)	3.4 ¹	1				
Fecundity (eggs/spawning)	>10,0001	2				
Average maximum size (cm)	18 ¹	1				
Average size at maturity (cm)	11.2 ¹	1				
Reproductive strategy	Broadcast spawner ¹	1				
Mean trophic level	3.4 ¹	3				
	Average Productivity Score	1.43				
Susceptibility Attribut	e Value	Score				
Availability (area overlap)	<10%	1				
Encounterability (the position of the	e High					
stock/species within the water colu	mn relative to	3				
the fishing gear)						
Selectivity of gear type	Retained	3				
Post-capture mortality	Retained	3				
	Average Susceptibility Score	2.50				
	PSA Risk Rating (From Table D3)	Pass				
	Pass					

and perhaps further south and the record from Santa Margarita Island on the Pacific coast of Baja California, Mexico is based solely on the now lost type of *Stolephorus cultratus*. It is a pelagic-neritic, with depth range from 0 - 142 m. Longnose anchovy is a schooling species and spawns throughout the year (Figure 12)¹.



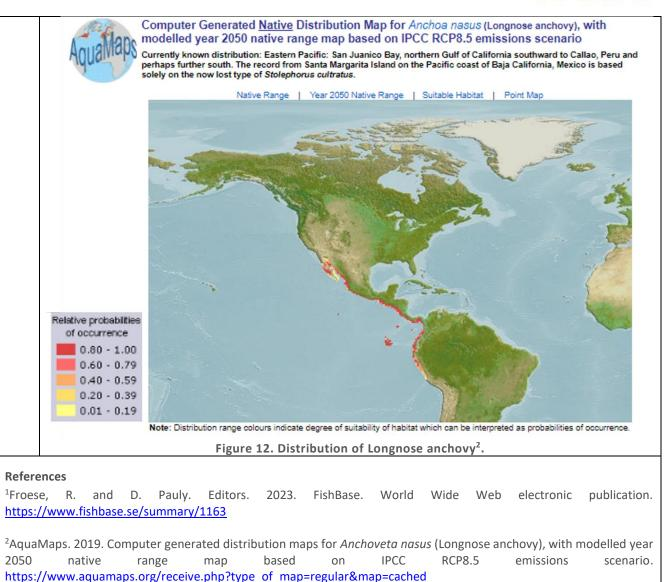


Table D2 - Productivity / Susceptibility attributes and scores.

Standard clauses 1.3.2.2

Productivity	High productivity		Low productivity
attributes	(Low risk, score = 1)		(high risk, score = 3)
Average age at maturity	<5 years	5-15 years	>15 years

Marine Ingredients Certifications Ltd (09357209) | Doc FISH2- Issued January 2022 – Version 2.2 | Approved by Libby Woodhatch Controlled Copy- No unauthorised copying or alteration permitted



Average maximum age	<10 years	10-25 years	>25 years
Fecundity	>20,000 eggs per year	100-20,000 eggs per year	<100 eggs per year
Average maximum size	<100 cm	100-300 cm	>300 cm
Average size at maturity	<40 cm	40-200 cm	>200 cm
Reproductive strategy	Broadcast spawner	Demersal egg layer	Live bearer
Mean Trophic Level	<2.75	2.75-3.25	>3.25

Susceptibility	L	ow susceptibility	Me	dium susceptibility	High susceptibility			
attributes	(۱	.ow risk, score = 1)	(me	edium risk, score = 2)	(high risk, score = 3)			
Areal overlap (availability) Overlap of the fishing effort with the species range	<	<10% overlap		10-30% overlap		>30% overlap		
Encounterability The position of the stock/species within the water column relative to the fishing gear, and the position of the stock/species within the habitat relative to the position of the gear		Low overlap with fishing gear (low encounterability).		Medium overlap with fishing gear.		High overlap with fishing gear (high encounterability). Default score for target species		
Selectivity of gear type	а	Individuals < size at maturity are rarely caught	а	Individuals < size at maturity are regularly caught.	а	Individuals < size at maturity are frequently caught		
Potential of the gear to retain species		Individuals < size at maturity can escape or avoid gear.		Individuals < half the size at maturity can escape or avoid gear.	b	Individuals < half the size at maturity are retained by gear.		
Post-capture mortality (PCM) The chance that, if captured, a species would be released and that it would be in a condition permitting subsequent survival	Evidence of majority released post- capture and survival.		Evidence of some released post-capture and survival.		Retained species or majority dead when released.			



D3		Average Susceptibility Score					
		1 - 1.75	1.76 - 2.24	2.25 - 3			
Average Productivity	1 - 1.75	PASS	PASS	PASS			
Score	1.76 - 2.24	PASS	PASS	TABLE D4			
	2.25 - 3	PASS	TABLE D4	TABLE D4			



FURTHER IMPACTS

The three clauses in this section relate to impacts the fishery may have in other areas. A fishery must meet the minimum requirements of all three clauses before it can be recommended for approval.

C1	Impac	ts on ETP Species - Minimum Requirements					
	F1.1	Interactions with ETP species are recorded.	Yes				
	F1.2 There is no substantial evidence that the fishery has a significant negative effect on ETP species.						
	F1.3	If the fishery is known to interact with ETP species, measures are in place to minimise mortality.	Yes				
		Clause outcome:	Pass				

F1.1 Interactions with ETP species are recorded.

In Peru, there are two onboard observer programs that report incidental catches in the pelagic fisheries.

One is a public program conducted by the IMARPE's national observer program ("*Programa Bitácoras de Pesca* – PBP", in Spanish). IMARPE has been operating PBP since 1996 and the information obtained with the program allows to characterize the dynamics of the fleet, quantify discards, characterize bycatch, describe the behaviour of the resources, their distribution and demographic structure, and quantify the interaction with superior predators, among others (Joo et al, 2016).

The other program is a private one named SALVAMARES, which was created in 2017 because of the FIP in place for anchovy fishery in northern-central region of Peru. SALVAMARES consists in a system of training crew on-board to collect data on Endangered, Threatened, Protected - ETP interactions (CeDePesca, 2023). In October 2017, SNP and IMARPE signed a specific agreement to collaborate on activities related to this FIP, including workshops on the impacts of the fishery on top predators, bycatch species and ETP species.

Interactions with ETP species are recorded. F.1.1 is met.

F1.2 There is no substantial evidence that the fishery has a significant negative effect on ETP species.

IMARPE¹ (2023) has reported an increase of interaction of anchovy fishery with birds this year, such as Guanay cormorant - *Phalacrocorax bougainvilli* ("guanay", in Spanish), Peruvian booby - *Sula variegate* ("piquero Peruviano", in Spanish), Peruvian pelican - *Pelecanus thagus* ("pelicano", in Spanish), Inca tern - *Larosterna inca* ("zarcillo", in Spanish) and sooty shearwater - *Ardenna grisea* ("pardela gris", in Spanish), which were found dead or dying on the hoopers. Apart from Peruvian booby, all these species are listed as "near threatened" by Union for Conservation of Nature's Red List of Threatened Species - IUCN's Red List (BirdLife International^{1,2,3}, 2018 and 2019). However, IMARPE¹ (2023) believed they might be stressed by the H5N1 bird flu, whose first outbreak was registered in November 2022 and by the coastal 2023 El Niño event, which led to a decrease on the availability of anchovy this year, the food source of the birds. As the birds are weak, they try to catch anchovy from the fishing gears and end up enrolled on the nets.

The available reports of PBP in IMARPE website registered some interactions with sea lions, birds, dolphins and turtles in 2018 and 2019 in northern Peru (IMARPE², 2023). The most common sea lion species interacting with the fishery was *Otarida flavensis* (*"lobo chusco"*, in Spanish), which is not evaluated by IUCN's Red List. The most common birds interacting with the fishery were the near threatened Peruvian booby and Franklin's Gull - *Larus pipixcan* (*"gaviota de Franklin"*, in Spanish), which is listed as *"least concern"* species by IUCN's Red List (BirdLife International⁴, 2018).

From 2015 to 2019, PBB noticed that Pelecaniformes were the seabirds that most interacted with Peruvian fishery (Rivadeneyra-Villafuerte and Román-Amancio 2021) [Figure 12]. The near threatened Sooty shearwater was the most frequently sighted species, followed by the critically endangered waved albatross - *Phoebastria irrorata* ("albatros de Galápagos", in Spanish) [BirdLife International⁵, 2018] and a genus of unidentified albatrosses (*Thalassarche* sp). The vulnerable pink-footed shearwater - *Ardenna creatopus* ("pardela de patas rosadas", in Spanish) [BirdLife International⁶, 2018] was also recorded, but in a lower amount.



Tabla 2. Número de registros de aves marinas observadas por año entre el 2015 y 2019 durante los viajes reportados en el Programa Bitácoras de Pesca.

	2015		2016		2017		2018		2019	
Especie	N° de avist.	(%)								
A. creatopus	20	0,48	7	0,29	76	2,26	19	0,39	63	1,32
A. grisea	333	7,99	208	8,74	247	7,33	352	7,29	499	10,47
P. irrorata	155	3,72	136	5,71	68	2,02	281	5,82	217	4,55
Thalassarche sp.	211	5,06	59	2,48	58	1,72	244	5,05	141	2,96

Figure 13. Number of records of seabirds observed per year between 2015 and 2019. Source: (Rivadeneyra-Villafuerte and Román-Amancio 2021).

ETP catches (including sea birds, marine mammals and reptiles) from a total of 48 observed trips, or 3,146 sets in northerncentral Peru (9.8% of total trips undertaken from 28 April – 01 August 2019) is summarised in the last SALVAMARES report (CeDePesca, 2019). The main results are described below.

Regarding seabirds, the species more commonly interacted were: the near threatened Peruvian booby (398 died), the least concern blue-footed booby - *Sula nebouxii* (*"Piquero de patas azules"*, in Spanish) [BirdLife International, 2021], the near threatened Peruvian pelican (100 caught but release alive) and the Guanay cormorant (809 died). The population size of these species is large (2,000,000 individuals for blue footed booby population and 3,700,000 individuals for guanay) and the mortality rates are low, representing between 0.02% and 0.3% and of total individuals observed.

Regarding interactions with marine mammals, mortality rate was very low. During that period, 12 common dolphins -Delphinus capensis ("delfín común", in Spanish) were caught with one death, 7 released alive and the rest which escape themselves. This dolphin has a "least concern" status, according to IUCN's Red List (Braulik et al., 2021). A total of 7,612 of the least concern southern fur seals - Arctocephalus australis ("lobos finos", in Spanish) [Cárdenas-Alayza et al, 2016] and 125,306 sea lions (O. flavescens) were also observed in that period, but only 2 seals and 53 sea lions died during the fishing operations.

In relation to marine reptiles, four species of turtles interacted with the fishery, the vulnerable olive Ridley turtle - *Lepidochelys olivacea* (*"tortuga golfina o pico de loro"*, in Spanish) [Abreu-Grobois et al, 2018], the endangered green turtle - *Chelonia mydas* (*"tortuga verde", in Spanish*) [Seminoff, 2004], the vulnerable leatherback turtle - *Dermochelys coriácea* (*"tortuga dorso de cuero",* in Spanish) [Wallace et al, 2013] and the vulnerable loggerhead turtle - *Caretta caretta* (*"tortuga cabezona",* in Spanish) [Casale and Tucker, 2017]. All the individuals were released alive.

In general terms, PBP and SALVAMARES programmes report many interactions of anchovy fishery with ETP species, but the mortality rates are low (SFP, 2021; CeDePesca, 2019).

There is no substantial evidence that the fishery has a significant negative effect on ETP species. F.1.2 is met.

F1.3 If the fishery is known to interact with ETP species, measures are in place to minimise mortality.

There are several measures in place to minimise the impacts on ETPs species, especially due the FIP that has been developed in Peru. Some of the measures are summarized by FishChoice (2019):

"The national protection and management of ETP species involves marine protected areas around islands and guaneras areas, as well as prohibition on hunting sea lions, and a prohibition on the possession, trade, transport or export of ETP species. Various government departments monitor the population status of ETP species.

Marine Ingredients Certifications Ltd (09357209) | Doc FISH2- Issued January 2022 – Version 2.2 | Approved by Libby Woodhatch Controlled Copy- No unauthorised copying or alteration permitted



In Peru, multiple different government departments have responsibility for different aspects of ETP management. MINAGRI, the Ministry for Agriculture prohibits the catch and transport of ETP species, SERNANP is the department responsible for protected areas, and SERFOR manages forests and fauna outside of protected areas. Hunting sea lions is prohibited, birds associated with the production of guano are protected. There is a system of MPAs prohibiting fishing around guaneras islands and points.

IMARPE promotes the adoption of Dolphin Safe practices and certification of fisheries. Some of the companies in the FIP use pingers on their nets to deter dolphins. It is not clear whether all the companies do this. It is not a policy of the fishery management or the FIP. However, if one company seems the value in pingers, it can be assumed it reduces dolphin interactions. Independently owned vessels that are not part of the companies within this FIP, do not use pingers on their nets. SERFOR and the Peruvian government has recently published a National Plan for the Conservation of Marine Turtles, approved in December 2019.

IMARPE has a department called the Office of Research on Superior Predators. One of their objectives is to develop indicators of changes in the marine environment. They conduct activities such as the estimation of population abundance, the study of the ecology of food and the study of reproductive parameters of guaneras birds (Peruvian pelican, Peruvian booby, Guanay cormorant, etc), the evaluation of the population abundance of sea lions on the Peruvian coast and monitoring of sea turtles. They conduct research cruises to study the distribution and abundance of birds and cetaceans.

There are overarching national measures designed to protect ETP species. The IHC fishery is not allowed to fish within 5 nm of the coast. This area is allowed to be fished by the DHC fishery. This measure protects many of the islands that are habitat to ETP species, from the disturbance of industrial fishing.

The FIP has implemented a private on-board observer program with the following aims:

- Characterize and estimate the bycatch of the fishery.
- Identify and quantify the species of birds and marine mammals that interact with the fishery.
- Collect information to identify the habitats on which it would be impacting the fishery.
- Provide advice on board to the crew members who are part of the Program "SALVAMARES".

The FIP has also implemented a program called 'SALVAMARES', which is a system of training crew on-board to act similar to observers, and collect data on ETP interactions. They are also trained in release techniques. The SALVAMARES cover 10% of the fleet. The information can be validated by the observer program which also covers this fleet, and comparisons of the data have been carried out, in order to improve the data collection.

There is a kit which has been developed and recommended for use, which includes devices to aid the release of turtles, dolphins and sharks. For there to be a commitment to implement the kit, it must be approved by the SNP scientific committee first. If the kit is issued to vessels, there should also be a summary of the release training and release kit work that has been occurring, to understand whether this has been applied to all FIP vessels yet.

The spatial overlap of the fishery with bird and mammal nesting areas is low because, with the exception of one island, all other islands are within the 5m inshore zone and therefore the IHC vessels are not allowed to fish there. There is a medium level of temporal overlap between the fishing seasons and the reproductive seasons of the critical TP species (pelicans and fur seals)."

Measures are in place to minimise mortality. F.1.3 is met.

References

Abreu-Grobois, A & Plotkin, P. (IUCN SSC Marine Turtle Specialist Group). 2008. *Lepidochelys olivacea*. The IUCN Red List of Threatened Species 2008: e.T11534A3292503. <u>https://www.iucnredlist.org/species/11534/3292503</u>

BirdLife International¹. 2018. *Leucocarbo bougainvilliorum*. The IUCN Red List of Threatened Species 2018: e.T22696810A133553624. <u>https://www.iucnredlist.org/species/22696810/133553624</u>

BirdLife International². 2018. *Pelecanus thagus*. The IUCN Red List of Threatened Species 2018: e.T22697619A132596827. https://www.iucnredlist.org/species/22697619/132596827

Marine Ingredients Certifications Ltd (09357209) | Doc FISH2- Issued January 2022 – Version 2.2 | Approved by Libby Woodhatch Controlled Copy- No unauthorised copying or alteration permitted



BirdLife International³. 2018. *Larosterna inca*. The IUCN Red List of Threatened Species 2018: e.T22694834A132576903. https://www.iucnredlist.org/species/22694834/132576903

BirdLife International⁴. 2018. *Larus pipixcan*. The IUCN Red List of Threatened Species 2018: e.T22694462A132553472. https://www.iucnredlist.org/species/22694462/132553472

BirdLife International⁵. 2018. *Phoebastria irrorata*. The IUCN Red List of Threatened Species 2018: e.T22698320A132641638. https://www.iucnredlist.org/species/22698320/132641638

BirdLife International⁶. 2018. *Ardenna creatopus*. The IUCN Red List of Threatened Species 2018: e.T22698195A132633266. https://www.iucnredlist.org/species/22698195/132633266

BirdLife International. 2019. Ardenna grisea. The IUCN Red List of Threatened Species 2019: e.T22698209A154440143. https://www.iucnredlist.org/species/22698209/154440143

BirdLife International. 2021. *Sula nebouxii*. The IUCN Red List of Threatened Species 2021: e.T22696683A168988087 https://www.iucnredlist.org/species/22696683/168988087

Braulik, G., Jefferson, T.A. & Bearzi, G. 2021. *Delphinus delphis* (amended version of 2021 assessment). The IUCN Red List of Threatened Species 2021: e.T134817215A199893039. <u>https://www.iucnredlist.org/species/134817215/199893039</u>

Cárdenas-Alayza, S., Oliveira, L. & Crespo, E. 2016. Arctocephalus australis. The IUCN Red List of Threatened Species 2016: e.T2055A45223529. <u>https://www.iucnredlist.org/species/2055/45223529</u>

Casale, P. & Tucker, A.D. 2017. *Caretta caretta* (amended version of 2015 assessment). The IUCN Red List of Threatened Species 2017: e.T3897A119333622. <u>https://www.iucnredlist.org/species/3897/119333622</u>

CeDePesca. 2019. INFORME N° 3 Programa "SALVAMARES" del proyecto de mejora de la pesquería de anchovy Peruviana chi. Temporada de pesca 2019-I. <u>https://cedepesca.net/wp-content/uploads/2020/01/2019-10-16_Report-of-the-Private-Observer-Program-on-board.pdf</u>

CeDePesca. 2023. Peruvian Anchovy (Indirect Human Consumption). <u>https://cedepesca.net/proyectos/peruvian-anchovy-indirect-human-consumption/</u>

FishChoice. 2019. Three-Year Audit Template. <u>https://fisheryprogress.org/sites/default/files/indicators-</u> <u>documents/Peruvian Anchovy IHC FIP Review 2019 GB2338 5.pdf#overlay-context=node/3546/actions-progress</u>

IMARPE¹. 2023. Informe de la pesca exploratoria de la anchovy en la región norte-centro (del 03 al 07 de junio del 2023). <u>https://www.gob.pe/institucion/imarpe/informes-publicaciones/4317845-informe-de-la-pesca-exploratoria-de-la-anchovy-en-la-region-norte-centro</u>

Joo, R., Grados, D., Bouchon, M. y Diaz, E. 2016. Optimum sample size for a program of observers on board fishing vessels targetting Peruvian anchovy (*Engraulis ringens*). Revista Peruviana de Biología, 23(2), 169 – 182. http://www.scielo.org.pe/scielo.php?script=sci_arttext&pid=S1727-99332016000200009

Rivadeneyra-Villafuerte, S., and G. Román-Amancio. 2021. Seabirds Occurence in Peruvian anchovy purse seine fishery between 2015-2019. Tenth Meeting of the Seabird Bycatch working Group. Virtual Meeting, 17-19 August 2021. 7 pp. IMARPRE. <u>https://www.acap.aq/working-groups/seabird-bycatch-working-group/sbwg-10/sbwg10-information-papers/3831-sbwg10-inf-21-seabirds-occurrence-in-peruvian-anchovy-purse-seine-fishery/file</u>

Seminoff, J.A. (Southwest Fisheries Science Center, U.S.). 2004. *Chelonia mydas*. The IUCN Red List of Threatened Species 2004: e.T4615A11037468. <u>https://www.iucnredlist.org/species/4615/11037468</u>

Marine Ingredients Certifications Ltd (09357209) | Doc FISH2- Issued January 2022 – Version 2.2 | Approved by Libby Woodhatch Controlled Copy- No unauthorised copying or alteration permitted



SFP. 2021. Anchovy Peruvian Northern-Central. FishSource profile. <u>https://www.fishsource.org/fishery_page/5524</u> Wallace, B.P., Tiwari, M. & Girondot, M. 2013. Dermochelys coriacea. The IUCN Red List of Threatened Species 2013: e.T6494A43526147. <u>https://www.iucnredlist.org/species/6494/43526147</u>

Links	
MarinTrust Standard clause	1.3.3.1
FAO CCRF	7.2.2 (d)
GSSI	D4.04, D.3.08

E 2	Impacts on Habitats - Minimum Requirements					
FZ	F2.1	Potential habitat interactions are considered in the management decision-making process.	Yes			
	F2.2 There is no substantial evidence that the fishery has a significant negative impact on physical					
	habitats.					
	F2.3	If the fishery is known to interact with physical habitats, there are measures in place to minimise and mitigate negative impacts.	Yes			
		Clause outcome:	Pass			

F2.1 Potential habitat interactions are considered in the management decision-making process.

On 12 April 2023, Peru's National Congress approved some amendments to the LGP Law N^o 25977), with important implications for fisheries management and conservation within the five nautical miles along its coasts, which is an important zone for the reproduction and breeding of multiple coastal species. Since the early 1990s, this has been an area where the fishing activities of industrial fleets have been restricted. The amendments to the law recognize the first five nautical miles adjacent to the Peruvian coast as a protection zone and establish the following measures (OCEANA, 2023):

- Prohibit large-scale fishing within the 5 nautical miles area, without exceptions;
- Prohibit mechanized purse-seiners of any size in the first 3 nautical miles;
- Require the fishing authority to approve a list of the fishing gear that will be allowed in the area, which must exclude any gear that is harmful to the habitat.

The Supreme Decree 012-2001-PE specifically forbids the utilization of the *"antifango"*, an unlawful apparatus positioned at the base of fishing nets. This device, when used in shallower waters, disrupts the seabed, causing detrimental effects on the habitat (MBA, 2023).

Peru's marine protected areas encompass an extent of 639,282 hectares, constituting 3.9% of the nation's marine expanse. These designated areas encompass the "Paracas National Reserve", the "Guano Islands and Capes National Reserve" and the "San Fernando National Reserve". As of now, no Vulnerable Marine Ecosystems (VMEs) have been charted within Peruvian waters.

Potential habitat interactions are considered in the management decision-making process. Sub-clause F2.1 is met.

F2.2 There is no substantial evidence that the fishery has a significant negative impact on physical habitats.

The consequences of fishing activities on habitats are linked to physical disruptions that occur when bottom gear comes into contact with the seafloor (ICES 2006). According to the provided definition, fishing gear utilized in pelagic fishing, like purse seines, do not have a direct impact on the seabed. Therefore, it is believed that these gear types do not exert any influence on the habitat (ICES 2006) (Grieve et al, 2014).

Data provided by the SALVAMARES for the northern fishery reported a total number of 147 interactions with the seabed in shallow water inlets (5% by number of total inlets fished). Sediments observed on the nets after fishing operations included mud, sand and rock and there was low negative interaction with biogenic structures or benthic species that could be damaged by the net (SALVAMARES 2019).

There is no substantial evidence that the fishery has a significant negative impact on physical habitats. F.2.2 is met.

Marine Ingredients Certifications Ltd (09357209) | Doc FISH2- Issued January 2022 – Version 2.2 | Approved by Libby Woodhatch Controlled Copy- No unauthorised copying or alteration permitted



F2.3 If the fishery is known to interact with physical habitats, there are measures in place to minimise and mitigate negative impacts.

Interaction with benthic habitats is limited, as the purse seine fishery is typically an epipelagic fishery occurring in the water column, so there is no evidence of negative impact with physical habitats.

As indicated above, measures are in place to protect the first nautical miles along its coasts.

From October 2018 the Government made available VMS data from the fleets to the Global Fishing Watch (GFW) application. Vessels from both industrial fleets are included. Mandatory VMS are in place, as required by PRODUCE Decrees №10/2010, №5/2012 and №01/2013. The electronic/radio log is required as well for the fishery (PRODUCE 2016).

Any violation of entry into Marine Protected Areas and Vulnerable Marine Ecosystems for fishing operations are prosecuted. Results of these prosecutions are published on the PRODUCE website.

Although the interaction of the fishery with physical habitats be low, there are measures in place to minimise and mitigate negative impacts. F.2.3 is met.

References

Grieve, C., Brady, D.C. & Polet, H. 2014. Best practices for managing, measuring and mitigating the benthic impacts of fishing – Part 1. Marine Stewardship Council Science Series 2: 18 – 88. https://repository.oceanbestpractices.org/bitstream/handle/11329/614/Grieve%20et%20al%202015.pdf?sequence=2

ICES 2006. Report of the Working Group on Ecosystem Effects of Fishing Activities (WGECO), 5 12 April 2006, ICES Headquarters, Copenhagen. ACE:05. 174 pp. <u>https://www.ices.dk/sites/pub/CM%20Doccuments/2006/ACE/WGECO06.pdf</u>

MBA. 2023. Draft Assessment for Review Anchovy, Peruvian (Chile, Peru) *Engraulis ringens*. Monterrey Bay Aquarium. Seafood Watch. <u>https://www.seafoodwatch.org/globalassets/sfw/pdf/expert-review/2022/100322/seafood-watch-peruvian-anchovy-chile-peru-27723.pdf</u>

OCEANA. 2023. Peru passes important ocean protection law to protect the first five nautical miles at sea. <u>https://oceana.org/press-releases/peru-passes-important-ocean-protection-law-to-protect-the-first-five-nautical-miles-at-sea/</u>

PRODUCE 2016. Decreto Supremo N° 024-2016. Establece medidas para fortalecer el control y vigilancia de la actividad extractiva para la conservación y aprovechamiento sostenible del recurso anchovy. Lima, 15 de noviembre de 2016. http://busquedas.elPeruviano.com.pe/download/url/decreto-supremo-que-establece-medidas-para-fortalecer-el-condecreto-supremo-n-024-2016-produce-1453690-4

SALVAMARES 2019. Onboard observer reports. Report No 3 (2019 12pp). <u>https://cedepesca.net/wp-content/uploads/2020/01/2019-10-16 Report-of-the-Private-Observer-Program-on-board.pdf</u>

MarinTrust Standard clause	1.3.3.2
FAO CCRF	6.8
GSSI	D.2.07, D.6.07, D3.09



F3 Ecosystem Impacts - Minimum Requirements							
r5	F3.1 The broader ecosystem within which the fishery occurs is considered during the management decision-making process.						
	F3.2	There is no substantial evidence that the fishery has a significant negative impact on the marine ecosystem.	Yes				
	F3.3	If one or more of the species identified during species categorisation plays a key role in the marine	Yes				
		ecosystem, additional precaution is included in recommendations relating to the total permissible					
		fishery removals.					
		Clause outcome:	Pass				
		ader ecosystem within which the fishery occurs is considered during the management decision-makin	• •				
	-	ghly dependent on environmental events, such as the El Niño-Southern Oscillation (ENSO) events with					
	-	h abundance and distribution of the species, often leading to stock crashes and cascading social and					
		chronic regime shifts in abundance between anchovy, sardines and other low trophic level (LTL) spo h in the Humboldt current large marine ecosystem - HCLME have been also described (Cubillos et al. 2					
north	to sout	In the numbolat carrent large marine ecosystem - netwie have been also described (cabillos et al. 2	2007).				
Data	on envi	ronmental factors (water temperature, phytoplankton and zooplankton, etc) is collected by IMARPE	during the				
		surveys and are taking into consideration during the assessment of the anchovy stocks. IMARPE also	-				
		he ecosystem, from algae up to marine macro-fauna, top predators, marine mammals and birds. Ac					
		2019), IMARPE is compiling all datasets into one ecosystem model to evaluate the impact of different					
press	ures.						
		w trophic level of the species, anchovy is also a key resource for some marine species in the HCLME, s					
-		n rely on it. IMARPE has highlighted the difficulties of predicting environmental variability due to el N					
		ents and note that focus should be on preservation of the resilience of key species in the ecosyster					
		he report <i>"Ficha de impacto de la pesquería de Anchovy sobre especies de by-catch y protegidas"</i> est of each species have been analysed to guaranty the LMTCP set by the authorities at the beginning of e					
		ders the needs of the entire ecosystem.	acii iisiiiiig				
50050	in consid						
The a	nchovy	fishery is managed by the Peruvian government based on methods applied for single-species fisheries.	However,				
	-	measures are in place to protect the species (temporally spawning and recruitment closures), Minimu					
Size (MLS), r	estricted areas and access to the fishery, restriction of bycatches amount, restrictions on juvenile	s catches,				
updat	tes on L	MTCP according to fishing and environmental biological factors though the year (CDN, 2022), etc;	which also				
-		nvironment and the species which rely on it. The increase pressure on the stock exerted in Peru by the					
		to the growing international demand for fishmeal and fish oil, has led authorities to gradually tighte					
	management regulations (especially those pertaining to the exploitation of anchovy) towards an Ecosystem Approach to						
Fisher	ries (Ava	adi et al, 2014).					
There	fore +	ne broader ecosystem within which the fishery occurs is considered during the management decision	n-making				
		ub-clause F3.1 is met.	m-making				
p. 000	,						
F3.2 T	There is	no substantial evidence that the fishery has a significant negative impact on the marine ecosystem.					
		2019) mentioned a publication titled "Impact Study of Anchovy Fishery on By-Catch and Protected					
		as "Fichas del Impacto", in Spanish), which elucidated relationships between various species popula					
		ulation, and the availability of food during specific reproductive periods. The analysis concluded					
		ary necessities have been adequately met in recent years, indicating that the anchovy fishery isn't e	xerting an				
adver	se influ	ence on species recovery.					



IMARPE has attempted to quantify the needs of the HLCME ecosystem and the species which rely on anchovy (IMARPE, 2020). The ecosystem study has shown that the predators with more than 50 % of anchovy in their diets were Peruvian boobies, Guanay cormorants, pelicans, Eastern Pacific bonito, other large pelagic, sea lions, catfishes and fur seals. Predators with more than 2 tons per km² per year of anchovy consumption were Eastern Pacific bonito, medium demersal, horse mackerels, other large pelagic and pacific mackerels. The conclusions of this study were that depletion experiments varying levels of fishing mortality of adult Peruvian anchovy Northern-Central stock, using both ecosystem models (without and with environmental forcing), indicated that at the status quo fishing mortality (F = 0,784) and level of anchovy depletion (around 19 % B₀), does not impact the abundance levels of more than 15 % of the other species and trophic groups by more than 40%, and also does not reduce the abundance level of any other species or trophic group by more than 70%.

Moreover, the fishery has no impact on the habitat and a relatively low impact on ETP species. LMTCPs are set by the authorities taking into consideration the predator species which rely on the resource.

It is concluded then that the fishery has not a significant negative impact on the marine ecosystem. Sub-clause F3.2 is met.

F3.3 If one or more of the species identified during species categorisation plays a key role in the marine ecosystem, additional precaution is included in recommendations relating to the total permissible fishery removals. Various safeguards have been implemented to preserve distinct tiers of the ecosystem.

Anchovy populations are highly monitored and regulated as well. Within the fishery-specific management system, robust protocols are established to determine the LMTCP, assuring that the stock remains within sustainable biological thresholds. The LMTCP is renewed annually and follows a two-stage release approach, subject to review prior to the second fishing season. For the subsequent fishing season, the LMTCP is determined using IMARPE's stock assessment outcomes. This is done according to a formula outlined in a decision table by IMARPE. The decision table computes the risk of the remaining spawning biomass falling below the biological limit reference point. This assessment considers data from acoustic surveys during closed seasons and landing data, ensuring the LMTCP adapts to the stock's current state.

The ongoing monitoring of juvenile and bycatch percentages occurs in real-time. To address bycatch, regulations stipulate that the catch's bycatch portion must not exceed 5%. Under PRODUCE's jurisdiction, the authority to close the IHC fishery during seasons with high juvenile proportions exists. The specific percentage of juveniles warranting a fishery closure is assessed seasonally. Monitoring the juvenile percentage relies on real-time catch reporting and observer input, while electronic logbooks submitted to PRODUCE record this data for each haul. Although landing over 10% juveniles is forbidden, exceptions are possible if reported immediately for area-specific temporary closures. Such information is included in electronic logbooks submitted to PRODUCE. Temporary closures can be enforced within hours or a few days based on the reported percentage exceeding 10% (FishChoice, 2019).

Therefore, if one or more of the species identified during species categorisation plays a key role in the marine ecosystem, additional precaution is included in recommendations relating to the total permissible fishery removals. F.3.3 is met.

References

Avadí, Á., Vázquez-Rowe, I. & Fréon. F. 2014. Eco-efficiency assessment of the Peruvian Anchovy steel and wooden fleets using the LCA+DEA framework, Journal of Cleaner Production (2014), <u>http://dx.doi.org/10.1016/j.jclepro.2014.01.047</u>

CDN.2022.ResoluciónMinisterialN°464-2022-PRODUCE.https://cdn.www.gob.pe/uploads/document/file/4013158/RM%20N%C2%BA%20464-2022-PRODUCE.pdf.pdf?v=1672537099464-2022-PRODUCE.

Cubillos, L., Serra, R., Freon, P., 2007. Synchronous patterns of fluctuation in three anchovy fisheries in the Humboldt Current system. Aquatic Living Resources 20, 69 – 75. Available at: <u>https://www.alr-journal.org/articles/alr/pdf/2007/01/alr008-07.pdf</u>



FishChoice. 2019. Three-Year Audit Template.	https://fisheryprogress.org/sites/default/files/indicators-				
documents/Peruvian Anchovy IHC FIP Review 2019 GB2338 5.pdf#overlay-context=node/3546/actions-progress					
IMARPE. 2020. Ecosystem impacts of fishing the low trophic level Peruvian anchovy in the Northern Humboldt Current					
Ecosystem. https://cedepesca.net/wp-content/uploads/2021/01/Tam-Ecosystem-impacts-2020.pdf					
Links					
MarinTrust Standard clause	1.3.3.3				
FAO CCRF	7.2.2 (d)				
GSSI	D.2.09, D3.10, D.6.09				

SOCIAL CRITERION

In addition to the scored criteria listed above, applicants must commit to ensuring that vessels operating in the fishery adhere to internationally recognised guidance on human rights. They must also commit to ensuring there is no use of enforced or unpaid labour in the fleet(s) operating upon the resource.



Appendix A - Determining Resilience Ratings

The assessment of Category B species described in this assessment report template utilises a resilience rating system suggested by the American Fisheries Society. This approach was chosen because it is also used by FishBase, and so the resilience ratings for many thousands of species are freely available online. As described by FishBase, the following is the process used to arrive at the resilience ratings:

"The American Fisheries Society (AFS) has suggested values for several biological parameters that allow classification of a fish population or species into categories of high, medium, low and very low resilience or productivity (Musick 1999). If no reliable estimate of r_m (see below) is available, the assignment is to the lowest category for which any of the available parameters fits. For each of these categories, AFS has suggested thresholds for decline over the longer of 10 years or three generations. If an observed decline measured in biomass or numbers of mature individuals exceeds the indicated threshold value, the population or species is considered vulnerable to extinction unless explicitly shown otherwise. If one sex strongly limits the reproductive capacity of the species or population, then only the decline in the limiting sex should be considered. We decided to restrict the automatic assignment of resilience categories in the Key Facts page to values of K, t_m and t_{max} and those records of fecundity estimates that referred to minimum number of eggs or pups per female per year, assuming that these were equivalent to average fecundity at first maturity (Musick 1999). Note that many small fishes may spawn several times per year (we exclude these for the time being) and large live bearers such as the coelacanth may have gestation periods of more than one year (we corrected fecundity estimates for those cases reported in the literature). Also, we excluded resilience estimates based on r_m (see below) as we are not yet confident with the reliability of the current method for estimating rm. If users have independent r_m or fecundity estimates, they can refer to Table 1 for using this information."

Parameter	High	Medium	Low	Very low
Threshold	0.99	0.95	0.85	0.70
r _{max} (1/year)	> 0.5	0.16 - 0.50	0.05 - 0.15	< 0.05
K (1/year)	> 0.3	0.16 - 0.30	0.05 - 0.15	< 0.05
Fecundity (1/year)	> 10,000	100 - 1000	10 - 100	< 10
t _m (years)	< 1	2 - 4	5 - 10	> 10
t _{max} (years)	1 - 3	4 - 10	11 - 30	> 30

[Taken from the FishBase manual, "Estimation of Life-History Key Facts", http://www.fishbase.us/manual/English/key%20facts.htm#resilience]



Appendix B

MarinTrust Fishery Assessment Peer Review Template

This section comprises a summary of the fishery being assessed against version 2 of the MarinTrust Standard.

Fishery under assessment	Anchovy Peru FAO 87	
Management authority (Country/State)	Ainistry of Production (PRODUCE)	
Main species	 Anchovy (Engraulis ringens) Carrot/red squat lobster (Pleuroncodes monodon) Longnose anchovy (Anchoa nasus) 	
Fishery location	Area FAO 87, Northern-Central Peruvian stock	
Gear type(s)	Purse seine	
Overall recommendation. (Approve/ Fail)	Approve	

Summary: in this section, provide any additional information about the fishery that the reviewers feel is significant to their decision.

The assessment is comprehensive and very complete. Only minor comments.

The peer-review (internal) comments have not been added. Not sure why is that.

General Comments on the Draft Report provided to the peer reviewer

Thanks, the "Fishery Assessment Peer Review Comments" section is for the addition of external peer reviewer comments, there isn't a space in the template for internal PR comments.

Summary of Peer Review Outcomes

Peer reviewers should review the fishery assessment report with the primary objective of answering the key questions listed in the table below. Where the situation is more complicated, reviewers may instead answer "See Notes".

	YES	NO	See Notes
A – Fishery Assessment			
1. Has the fishery assessment been fully completed, using the recognised MarinTrust fishery assessment methodology and associated guidance?	Х		
2. Does the Species Categorisation section of the report reflect the best current understanding of the catch composition of the fishery?	Х		
3. Are the scores in the following sections accurate (i.e. do the scores reflect the			
evidence provided)?			
Section M - Management	Х		
Category A Species	Х		
Category B Species			NA
Category C Species			NA
Category D Species	Х		
Section F – Further Impacts	Х		

Detailed Peer Review Justification

Peer reviewers should provide support for their answers in the boxes provided, by referring to specific scoring issues and any relevant documentation as appropriate.

Detailed justifications are only required where answers given are one of the 'No' options. In other (Yes) cases, either confirm 'scoring agreed' or identify any places where weak rationales could be strengthened (without any implications for the scores).

Boxes may be extended if more space is required.

1. Is the scoring of the fishery consistent with the MarinTrust standard, and clearly based on the evidence presented in the assessment report?

The assessment report is adequate, it provides the information necessary to justify the scores assigned to the different categories. Only minor comments in the respective sections.

Certification body response

OK

2. Has the fishery assessment been fully completed, using the recognised MARINTRUST fishery assessment methodology and associated guidance?

Yes, the Marintrust fishery assessment methodology and associated guidance has been adequately and clearly applied to this assessment.

Certification body response

OK

3. Does the Species Categorisation section of the report reflect the best current understanding of the catch composition of the fishery?



Yes. It is not easy to select the bycatch species for this particular fishery because as the auditor indicates the catch profiles varies depending on different circumstance (climate, area of operation, etc). But the information and the methodology used seems to be adequate and the main species selected (munida and samasa) make sense to me. Only category A and D species are identified in the catch.

Certification body response

ОК

3M. Are the scores in "Section M – Management" clearly justified?

Yes, they clearly justified. Just a couple of comments:

M1.5 Do you know if the small-scale sector is also involved in that decision-making process? And if so, how powerful are they in comparation to the industrial fishery?

M2.3 Paragraph 6 in that sub-sections seems to refer to the southern stock. I would say that the catch and under-reporting of juveniles is still a problem in the anchoveta fishery. Also, the mix of some DHC catch as IHC catch. But these issues seem to be improving.

Certification body response

M.1.5 According to Cedepesca (2023): "The fishing fleets targeting the Northern-Central stock of anchovy are divided in three, according to their fishing capacity: There is an artisanal fishing fleet of vessels of less than 10 m³ GRT; a small-scale fishing fleet of vessels of more than 10 m³ GRT and less than 32.6m³ GRT; and an industrial fishing fleet of vessels larger than 32.6 m³. Landings from the artisanal and small-scale fleets should be used for direct human consumption, and only industrial landings are to be used to produce fishmeal." Thus, small-scale fleet is out of the scope of this assessment. There is a Fishery Improvement Project- FIP for Peruvian anchovy for Indirect Human Consumption and a FIP for Peruvian anchovy for Direct Human Consumption and even different quotas for these two different uses of anchovy resource, although in some meetings organized within the FIP stakeholders from both fleets have participated. Details of participation of small-scale fishery can be found in Cedepesca (2023).

M.2.3 I agree with your observation. I deleted this paragraph because indeed refers to the southern stock, thus it is out of the scope.

Reference

Cedepesca. 2023. Peruvian Anchovy (Direct Human Consumption). <u>https://cedepesca.net/proyectos/peruvian-anchovy-direct-human-consumption/</u>

3A. Are the "Category A Species" scores clearly justified?

Yes. The information provided is up-to-date and adequate. To be totally honest I am not sure yet that the reference points (A2.2) used by the IMARPE are adequately justified in their reports, but a lot of data is collected by the IMARPE and the fishery is managed in a real-time which so far has worked relatively well.

Certification body response

ОК

3B. Are the "Category B Species" scores clearly justified?

No category B species identified in the fishery.

Certification body response

ОК



3C. Are the "Category C Species" scores clearly justified? No category C species identified in the fishery. Certification body response

ОК

3D. Are the "Category D Species" scores clearly justified?

Yes, a PSA has been conducted for the two selected species identified (munida and samasa). The scores given and justifications seem to be adequate. No relevant issues found (all the species get a "pass" at the first step). My only comment is that the auditor has used footnotes to the references section for the first species but not for the second species. I would recommend to unify it.

Certification body response

Thank, I have unify them now.

3F. Are the scores in "Section F – Further Impacts" clearly justified?

Yes, the information provided for supporting the scores are complete and up to date. Interaction of the fishery (F2) with habitats is limited. And a bycatch data collection program is in place and the impact of the fishery on ETP species (F1) seems to be relatively low. My only comment for this F1 section is that I think the prohibition for the IHC fishery to work within 5 nm of the coast is more aimed to reduce conflicts between both the industrial and small-scale fishery (and promote the DHC fishery) than to reduce interactions with ETP species (but yes, the measure probably also helps to reduce interactions with coastal birds).

For F3.3., I would say that the first two paragraphs are probably more relevant in other sections, this sub-section specifically ask about the key role of anchoveta in the ecosystem. Also, for F3.3 a "Yes" instead of "Pass" should be included in the scoring table. Scores correct.

Certification body response

F.1. I agree.

F.3.3 It makes sense to me. I have deleted these paragraphs and changes the "Pass" for "Yes".

Optional: General comments on the Peer Review Draft Report

Certification body response

48



Glossary

Non-target: Species for which the gear is not specifically set, although they may have immediate commercial value and be a desirable component of the catch. OECD (1996), Synthesis report for the study on the economic aspects of the management of marine living resources. AGR/FI(96)12

Target: In the context of fishery certification, the target catch is the catch of stock under consideration by the unit of certification – i.e. the fish that are being assessed for certification and ecolabelling. (GSSI)